

## JHCPB Joint Venture

# **Out-of-Hours Work Protocol**

## RIC-JHC-PLN-00-PL-290-003

| Project        | Design and Construction of Rozelle Interchange Project |
|----------------|--|
| Design Lot No. | 00-PL-290  |
| Document No.   | RIC-JHC-PLN-00-PL-290-003                              |
| Revision Date  | 06 August 2019   |

### **Document Approval**

| Rev | Date       | Prepared by                      | Reviewed by                       | Approved by | Remarks                           |
|-----|------------|----------------------------------|-----------------------------------|-------------|-----------------------------------|
| Α   | 22/03/2019 | Natalie Jongebloed               | Charles Scarf                     | N/A         | Draft for RMS review              |
| В   | 10/04/2019 | Alison Kriegel                   | Jacinta Fuller                    | N/A         |                                   |
| С   | 13/05/2019 | Zoe McLaughlin                   | Alison Kriegel                    | N/A         | Updated to address<br>AA comments |
| 00  | 21/05/2019 | Alison Kriegel                   | Alison Kriegel                    | N/A         | For DPE submission                |
| 01  | 10/07/2019 | Stephan Mitchell<br>Katie Baxter | Alison Kriegel /<br>Charles Scarf | N/A         | In response to DPE<br>Comments    |
| 02  | 30/07/2019 | Alison Kriegel                   | Charles Scarf                     | N/A         | In response to DPE<br>Comments    |
| 03  | 6/08/2019  | Charles Scarf                    | Charles Scarf                     |             | Accepting DPE<br>Comments         |



## **Contents**

| 1.   | Introduction   | 4  |
|------|--|----|
| 2.   | Construction hours   | 5  |
| 2.1. | Minister's Conditions of Approval  | 5  |
| 2.2. | Revised Environmental Management Measures                                | 8  |
| 3.   | OOHW Assessment Process  | 9  |
| 3.1. | OOHW Justification   | 9  |
| 3.2. | OOHW Permit  | 9  |
| 4.   | OOHW Noise and Vibration Assessment                                      | 10 |
| 4.1. | Noise  | 10 |
| 4.2. | Vibration  | 10 |
| 4.3. | Ground-borne Noise   | 10 |
| 4.4. | Highly Noise Intensive Works   | 10 |
| 4.5. | Coordination of OOHW approved by an EPL                                  | 11 |
| 5.   | OOHW Noise and Vibration Management and Mitigation Measures              | 12 |
| 6.   | Approval of OOHW not subject to an EPL                                   | 14 |
| 7.   | OOHW Stakeholder Consultation and Communication                          | 15 |
| 8.   | External Approval Authorities for OOHW                                   | 16 |
| 8.1. | DPE  | 16 |
| 8.2. | Environmental Representative and Acoustics Advisor                       | 16 |
| 9.   | OOHW Monitoring  | 17 |
| 9.1. | Noise and Vibration Monitoring   | 17 |
| 10.  | OOHW Exceedances / Non-conformances                                      | 18 |
| 10.1 | I. Management response   | 18 |
| 10.2 | 2. Reporting   | 18 |
| Ta   | ble of Tables  |    |
|      | le 1 Minister's Conditions of Approval requirements                      | 6  |
|      | le 2 Revised environmental management measures relevant to this Protocol |    |
|      | le 3 Triggers for additional mitigation measures – airborne noise        |    |
|      | le 4 Triggers for additional mitigation measures - vibration             |    |
|      |  |    |
| An   | nexures  |    |
| Ann  | exure A JHCPB Rozelle Interchange OOHW Protocol Approval Flow Chart      | 19 |



## **Glossary/Abbreviations**

| Abbreviation/Term  | Definition  |
|--------------------|---|
| AA                 | Acoustics Advisor   |
| CNVG               | Roads and Maritime Construction Noise and Vibration Guideline   |
| CNVIS              | Construction Noise and Vibration Impact Statement               |
| CoA                | Condition of Approval   |
| DPE                | NSW Department of Planning and Environment                      |
| EPA                | NSW Environment Protection Authority                            |
| EPL                | Environment Protection Licence                                  |
| ER                 | Environmental Representative                                    |
| ICNG               | Interim Construction Noise Guidelines (DECC, 2009)              |
| JHCPB              | John Holland CPB Contractors Joint Venture                      |
| NML                | Noise management level  |
| NVMP               | Noise and Vibration Management Plan                             |
| OOHW               | Out-of-Hours Work   |
| POEO Act           | Protection of the Environment Operations Act 1997               |
| Project            | Design and Construction of the Rozelle Interchange Project      |
| Protocol, the      | Out-of-Hours Work Protocol (this document)                      |
| REMM               | Revised environmental management measure                        |
| Roads and Maritime | Roads and Maritime Services                                     |
| Secretary, the     | The Secretary of the NSW Department of Planning and Environment |
| TfNSW              | Transport for NSW   |



### 1. Introduction

This Out-of-Hours Work Protocol (herein referred to as the Protocol) for the Rozelle Interchange Project (the Project) has been prepared in accordance with conditions of approval (CoA) E73(d) and E77. It defines the process for assessment and approval of work undertaken outside of standard construction working hours (out-of-hours work, OOHW) that is not subject to an Environment Protection Licence (EPL).

All works covered by Infrastructure Approval 7485 are intended to be performed subject to an EPL. In the event OOHW are required that will not be undertaken subject to an EPL the Secretary Environmental Representative (ER) and Acoustic Advisor (AA) will be notified as soon as possible and prior to implementing the planning and consultation requirements of this Protocol. Notification will include details of the works, including; location and duration, with further details to be included in the OOHW Permit. A copy of the current EPL premise boundary is available on the Project Website (https://www.westconnex.com.au).

OOHW that is not subject to an EPL has the potential to exceed relevant noise management levels (NMLs) determined in accordance with the approach outlined in the Interim Construction Noise Guidelines (DECC, 2009) (ICNG). As OOHW has the potential to impact on the amenity of adjacent sensitive receivers, the work requires assessment and approval prior to commencement.

In accordance with CoA E70, tunnelling activities, haulage of spoil, delivery of materials, works within an acoustic shed and tunnel fit out works are permitted to be carried out 24 hours a day, seven days a week, and are not subject to this Protocol.

CoA E77 requires that this Protocol is prepared in consultation with the AA and the EPA and approved by the Secretary. REMM NV5 also requires that this Protocol be developed in consultation with the EPA, Department of Planning and Environment and endorsed by the AA.

In accordance with CoA E77 and REMM NV5, this Protocol has been prepared in consultation with the AA, who endorsed this Protocol on 24 May 2019. JHCPB contacted the EPA on 8 April 2019 to advise that the NVMP (including this Protocol) would be provided for their review on 9 April 2019. EPA advised on 9 April 2019 that the NVMP would not be reviewed by the EPA, and any EPA noise management expectations would be specified in the Project's Environmental Protection License (EPL).

Consultation and approval with Department of Planning and Environment (the Secretary) has occurred through the review process of this Protocol, prior to commencement of the works.



### 2. Construction hours

The CoA defines the approved working hours for the Project. The standard construction working hours for the Project are defined in CoA E68 and E69 as being:

- 7:00 am to 6:00 pm Mondays to Fridays, inclusive;
- 8:00 am to 6:00 pm Saturdays; and
- At no time on Sundays or public holidays.

In accordance with CoA E73(d), this Protocol defines the process for the assessment and approval of work that is not subject to an EPL and needs to occur outside of the time periods stipulated above (i.e. needs to occur during an OOHW period).

This Protocol will apply to the two following OOHW periods:

- OOHW Period 1:
  - Monday to Friday: 6pm to 10pm;
  - Saturday: 7am to 8am and 6pm to 10pm; and
  - Sunday and Public Holidays: 8am to 6pm;
- OOHW Period 2:
  - Monday to Friday: 10pm to 7am;
  - Saturday: 10pm to 8am; and
  - Sunday and Public Holidays: 6pm to 7am.

### 2.1. Minister's Conditions of Approval

The CoA relevant to this Protocol are listed in Table 1 below. A reference is also included to indicate where the CoA is addressed in this Protocol or other Project documents.



Table 1 Minister's Conditions of Approval requirements

| CoA<br>No. | Condition Requirements  | Document Reference  | How addressed   |
|------------|---|---|---|
| E73        | Notwithstanding Conditions E68 to E72 works may be undertaken outside the hours specified under those conditions in the following circumstances:  | Section 3 of this Protocol  | Section 3 of this Protocol addresses that any out of hour works are to be                         |
|            | (d) works approved under an Out-of-Hours Work Protocol for works not subject to an EPL as required by Condition E77;  |   | undertaken in line with this protocol.  |
| E75        | Out-of-hours works that are regulated by an EPL as per Condition E73(c) or through the Out-of-Hours Work Protocol as per Condition E77 include:   | Section 3 of this Protocol  | Section 3 of this Protocol outlines the type of works relevant to this out                        |
|            | (a) works which could result in a high risk to construction personnel or public safety, based on a risk assessment carried out in accordance with AS/NZS ISO 31000:2009 "Risk Management – Principles and Guidelines"; or   |   | of hours works Protocol.  |
|            | (b) where the relevant road network operator has advised the Proponent in writing that carrying out the works and activities could result in a high risk to road network operational performance; or  |   |   |
|            | (c) where the relevant utility service operator has advised the Proponent in writing that carrying out the works and activities could result in a high risk to the operation and integrity of the utility network; or   |   |   |
|            | (d) where the TfNSW Transport Management Centre (or other road authority) has advised the Proponent in writing that a road occupancy licence is required and will not be issued for the works or activities during the hours specified in Condition E68 and Condition E69; or                             |   |   |
|            | (e) where Sydney Trains (or other rail authority) has advised the Proponent in writing that a Rail Possession is required.  |   |   |
|            | Note: Other out-of-hours works can be undertaken with the approval of an EPL, or through the project's Out-of-Hours Work Protocol for works not subject to a EPL.   |   |   |
| E76        | In order to undertake out-of-hours work described in Condition E75, the Proponent must identify appropriate respite periods for the out-of-hours works in consultation with the community at each affected location. This consultation must include (but not be limited to) providing the community with: | Section 7 of this Protocol<br>Communication Strategy<br>Section 8.5.2 of the NVMP | Section 7 and 8 of this Protocol outline respite periods and community consultation requirements. |
|            | (a) a schedule of likely out-of-hours work for a period no less than three (3) months;  |   |   |
|            | (b) the potential works, location and duration;   |   |   |
|            | (c) the noise characteristics and likely noise levels of the works; and   |   |   |
|            | (d) likely mitigation and management measures.  |   |   |
|            | The outcomes of the community consultation, the identified respite periods and the scheduling of the likely out-of-hour works must be provided to the AA, EPA and the Secretary.  |   |   |
| E77        | An Out-of-Hours Work Protocol must be prepared to identify a process for the consideration, management and approval of works which are outside the hours defined in Conditions E68 and  | This Protocol   | This protocol identifies a process for works which are outside the hours                          |



| CoA<br>No. | Condition Requirements  | Document Reference   | How addressed   |
|------------|---|--|---|
|            | E69, and that are not subject to an EPL. The Protocol must be approved by the Secretary prior to commencement of the works. The Protocol must be prepared in consultation with the EPA and AA. The Protocol must:   |  | defined in Conditions E68 and E69 and that are not subject to an EPL. Section 1 identifies the consultation undertaken. |
|            | (a) provide a process for the consideration of out-of-hours works against the relevant noise and vibration criteria, including the determination of low and high-risk activities;   | Section 4 of this Protocol                                     | Section 6 of this Protocol defines low and high risk activities.  |
|            | (b) provide a process for the identification of mitigation measures for residual impacts, including respite periods in consultation with the community at each affected location, consistent with the requirements of Condition E76   | Sections 5 and 7 of this<br>Protocol<br>Communication Strategy | Section 5 and 7 of this Protocol outlines the mitigation measures for residual impacts and consultation requirements.   |
|            | (c) identify procedures to facilitate the coordination of out-of-hours works approved by an EPL to ensure appropriate respite is provided;  | Section 4.4 of this Protocol                                   | Section 4. of this Protocol outlines procedures to ensure appropriate respite is provided.                              |
|            | (d) identify an approval process that considers the risk of activities, proposed mitigation, management, and coordination, including where:   | Sections 6 and 8 of this Protocol                              | Section 6 and 8 of this Protocol outline the approval process.  |
|            | (i) low risk activities can be approved by the ER in consultation with the AA, and  |  |   |
|            | (ii) high risk activities that are approved by the Secretary; and   |  |   |
|            | (e) identify Department, EPA and community notification arrangements for approved out of hours works, which maybe detailed in the Communication Strategy.   | Section 7 of this Protocol<br>Communication Strategy           | Section 7 of this Protocol identifies notification arrangements for approved out of hours works.                        |
| E82        | Mitigation measures must be applied when the following residential ground-borne noise levels are exceeded:  (a) evening (6:00 pm to 10:00 pm) — internal LAeq (15 minute): 40 dB(A); and  (b) night (10:00 pm to 7:00 am) — internal LAeq (15 minute): 35 dB(A).  The mitigation measures must be outlined in the Construction Noise and Vibration Management Sub-plan, including in any Out-of-Hours Work Protocol, required by Condition E77. | Section 5.3 of the NVMP.                                       | Tunnelling activities are not subject to this Protocol. CoA assessment of GBN is not applicable.                        |



## 2.2. Revised Environmental Management Measures

Table 2 lists the revised environmental management measures (REMMs) for the Project that are relevant to this Protocol. This includes relevant references to where the commitment has been addressed in this Protocol and/or other Project documents.

Table 2 Revised environmental management measures relevant to this Protocol

| Ref<br># | Commitment  | Reference to where addressed      |
|----------|---|-----------------------------------|
| NV5      | An out-of-hours works protocol will be developed for the construction of the project. The protocol will include:  | This Protocol                     |
|          | <ul> <li>Details of works required outside standard construction hours,<br/>including justification of why the activities are required outside<br/>standard construction hours</li> </ul>   | Section 3 of this Protocol        |
|          | <ul> <li>Measures that will be implemented to manage potential impacts<br/>associated with works outside standard construction hours</li> </ul>   | Section 5 of this Protocol        |
|          | <ul> <li>Location and activity specific noise and vibration impact<br/>assessment process(es) that will be followed to identify<br/>potentially affected receivers, clarify potential impacts and select<br/>appropriate management measures</li> </ul> | Section 4 of this Protocol        |
|          | <ul> <li>Details of the approval process (internal and external) for works<br/>proposed outside standard construction hours</li> </ul>  | Sections 6 and 8 of this Protocol |
|          | The protocol will be included in the CNVMP, prepared in consultation with NSW Department of Planning and Environment and the NSW EPA, endorsed by the Acoustics Advisor for the project and implemented during construction of the project.             | Section 8 of this Protocol NVMP   |



### 3. OOHW Assessment Process

### 3.1. OOHW Justification

Construction work associated with the Project will be undertaken in accordance with the assessment and management approach outlined in the ICNG and the Roads and Maritime Construction Noise and Vibration Guideline (CNVG).

The ICNG outlines the standard construction hours for the Project and requires that work proposed outside of these hours must be appropriately justified. These requirements are reflected in CoA E68 to E72 for the Project. In general, OOHW undertaken on public infrastructure projects, such as on road construction projects where the OOHW is necessary to sustain the operational integrity of roads, is considered justified in the ICNG.

As per CoA E75, OOHW not subject to an EPL (works items that are not scheduled activities under the POEO Act and are outside of the EPL premise boundary) that are regulated through this Protocol include:

- Works which could result in a high risk to construction personnel or public safety, based on a risk assessment carried out in accordance with AS/NZS ISO 31000:2009 "Risk Management – Principals and Guidelines",
- Where the relevant road network operator has advised JHCPB in writing that carrying out the works and activities could result in a high risk to road network operational performance.
- Where the relevant utility service operator has advised JHCPB in writing that carrying out the works and activities could result in a high risk to the operation and integrity of the utility network,
- Where the Transport for New South Wales (TfNSW) Transport Management Centre (or other road authority) has advised JHCPB in writing that a road occupancy licence is required and will not be issued for the works or activities during the hours specified in CoAs E68 and E69, and
- Where Sydney Trains (or other rail authority) has advised JHCPB in writing that a Rail Possession is required.

## 3.2. OOHW Permit

For any proposed OOHW, the following process will be carried out:

- 1. An OOHW Permit will be prepared that summarises the activities, equipment required, location and duration and includes a detailed justification for works (in accordance with Section 3.1),
- 2. The OOHW Permit will be submitted to the Environment Team, who will undertake a noise and vibration assessment for the OOHW (refer to Section 4). Predicted noise impacts and appropriate mitigation measures will be determined as per Section 5 of this Protocol.
- 3. The JHCPB Environment and Suitability Manager will determine whether the justification for the OOHW works is satisfactory.
- 4. Approval of the OOHW Permit will follow the process outlined in Section 6 of this Protocol,
- 5. Community consultation and notification will be undertaken in accordance with the Communication Strategy, as outlined in Section 7 of this Protocol, and
- 6. Monitoring will be undertaken in accordance with Section 9 of this Protocol and the Project's Construction Noise and Vibration Monitoring Program.



## 4. OOHW Noise and Vibration Assessment

### 4.1. Noise

To manage potential impacts from noise and vibration during OOHW, JHCPB's noise and vibration specialists have developed tools that enable the prediction and assessment of potential noise and vibration impacts resulting from proposed OOHW in specific work areas (refer to Section 7.3 of the NVMP for information regarding the prediction tools). These prediction tools provide assistance in managing noise and vibration impacts on sensitive receivers, based on the specific work areas and types of construction machinery operating in the work area. The tools will identify the potentially affected sensitive receivers, the predicted impacts and any additional mitigation measures required. To minimise cumulative noise impacts, the prediction tools will also consider any other OOHW that is planned during the proposed OOHW.

The results of the OOHW noise assessment, including the selection of reasonable and feasible management measures from the NVMP, ICNG and CNVG, will be considered by the JHCPB construction team and the Environment and Sustainability Manager. This will be used to determine the appropriate approval pathway for the OOHW. Ongoing monitoring and validation of predictive outputs will be undertaken as detailed in the NVMP. Monitoring and validation are to be undertaken in accordance with Section 5.

#### 4.2. Vibration

If vibration intensive activities are proposed as OOHW and have the potential to impact on sensitive receivers or structures, they will be assessed for compliance with minimum working distances as defined in relevant Construction Noise and Vibration Impact Statements (CNVISs) (refer to Section 7.2 of the NVMP) including:

- Cosmetic structural damage impacts,
- Disturbance to building occupants due to vibration.

Ongoing monitoring and validation of predictive outputs will be undertaken as detailed in the NVMP.

#### 4.3. Ground-borne Noise

When assessing works under the Protocol, impacts to receivers will consider cumulative impacts if the receiver is also affected by tunnelling ground-borne noise at residential levels identified in CoA E82; 40dB(A) 6pm-10pm and 35dB(A) 10pm-7am. Inputs to the assessment will use validated ground-borne noise predictions using the tools detailed in the NVMP.

## 4.4. Highly Noise Intensive Works

In accordance with CoAs E72 and E73, except as permitted by an EPL or approved under this Protocol, highly noise intensive works that result in an exceedance of the applicable NML at the same receiver will be undertaken:

- Between the hours of 8:00 am and 6:00 pm Monday to Friday,
- Between the hours of 8:00 am and 1:00 pm Saturday, and
- In continuous blocks not exceeding three hours each with a minimum respite from those activities and works of not less than one hour between each block.

'Continuous' includes any period during which there is less than one-hour respite between recommencing any of the work that are the subject of the condition.

For OOHW subject to this Protocol that involves the use of highly noise intensive equipment:

Highly noise intensive equipment will be used prior to 10 pm where reasonable and feasible,



- Where the above cannot be achieved, the equipment will be used prior to midnight where reasonable and feasible, and
- JHCPB will consider use of alternative respite periods to minimise noise impacts, such as reduced respite periods to try and complete highly noise intensive works as early in the night as possible.

In accordance with CoA E76, to identify the appropriate respite periods for work proposed under this Protocol, JHCPB will consult with the AA and the community at each affected location. The affected locations will be identified from the Project's noise prediction tool outputs for the proposed OOHW. The outcomes of the consultation and the noise prediction tool outputs will also be used to identify appropriate mitigation measures to be implemented for the proposed OOHW. The process for stakeholder consultation for OOHW is further detailed in Section 7.

## 4.5. Coordination of OOHW approved by an EPL

As part of the noise and vibration assessment process, JHCPB will ensure all OOHW permitted by either an EPL or this protocol are co-ordinated to implement appropriate respite and/or mitigation measures for potentially affected sensitive receivers in accordance with condition of approval E78.



# 5. OOHW Noise and Vibration Management and Mitigation Measures

Following the noise assessment process as described in Section 4, the most appropriate reasonable and feasible management measures will be determined in accordance with the CNVG. Table 3 and Table 4 detail the relevant additional mitigation measures from the CNVG to be applied during OOHW.

Table 3 Triggers for additional mitigation measures – airborne noise

| Predicted airborne LAeq(15min) noise level at receiver |                 |                  | Additional mitigation measures     |                   |
|--|-----------------|------------------|------------------------------------|-------------------|
| Perception   | dB(A) above RBL | dB(A) above NML- | Type <sup>1</sup>                  | Mitigation levels |
| All hours  |                 |                  |                                    |                   |
| 75 dB(A) or greater                                    |                 |                  | N, V, RO                           | HA NML            |
| OOHW period 1 <sup>2</sup>                             |                 |                  |                                    |                   |
| Noticeable   | 5-10            | <5               |                                    | NML               |
| Clearly audible  | 10- 20          | 5-15             | N, R1, DR                          | NML + 5           |
| Moderately intrusive                                   | 20-30           | 15-25            | V, N, R1, DR                       | NML + 15          |
| Highly intrusive                                       | >30             | >25              | V, N, R1, DR, SN                   | NML + 25          |
| OOHW period 2 <sup>3</sup>                             |                 |                  |                                    |                   |
| Noticeable   | 5-10            | <5               | N                                  | NML               |
| Clearly audible  | 10-20           | 5-15             | V, N, R2, DR                       | NML + 5           |
| Moderately intrusive                                   | 20-30           | 15-25            | V, N, SN, R2, DR                   | NML + 15          |
| Highly intrusive                                       | >30             | >25              | AA <sup>4</sup> , V, N, SN, R2, DR | NML + 25          |

Note:

- 1. AA: alternative accommodation, V: verification, N: notification, DR: duration respite, R1: respite period 1, R2: respite period 2, RO: respite offer, SN: receiver specific contact (individual letter / email, phone call, and/or individual briefing session)
- 2. OOHW Period 1 refers to Mon-Fri (6pm-10pm), Sat (7am-8am & 1pm-10pm), Sun/Pub Hol (8am-6pm).
- 3. OOHW Period 2 refers to Mon-Fri (10pm-7am), Sat (10pm-8am), Sun/Pub Hol (6pm-7am).
- 4. Temporary relocation to be offered where construction works are planned to extend over more than two consecutive nights at that impact classification

Table 4 Triggers for additional mitigation measures - vibration

| Predicted vibration level at receiver Additional mit |                                | tigation measures      |  |  |
|--|--------------------------------|------------------------|--|--|
|  | Type <sup>1</sup>              | Apply to               |  |  |
| OOHW period 1 <sup>2</sup>                           |                                |                        |  |  |
| Predicted vibration exceeds maximum levels           | V, N, RO, RP, SN               | All affected receivers |  |  |
| OOHW period 2 <sup>3</sup>                           |                                |                        |  |  |
| Predicted vibration exceeds maximum levels           | AA <sup>4</sup> , V, N, RP, SN | All affected receivers |  |  |

Note:

- 1. AA: alternative accommodation, RP: respite period, RO: respite offer, V: verification, N: notification, SN: receiver specific contact (individual letter / email, phone call, and/or individual briefing session)
- 2. OOHW Period 1 refers to Mon-Fri (6pm-10pm), Sat (7am-8am & 1pm-10pm), Sun/Pub Hol (8am-6pm).
- 3. OOHW Period 2 refers to Mon-Fri (10pm-7am), Sat (10pm-8am), Sun/Pub Hol (6pm-7am).
- 4. Temporary relocation to be offered where construction works are planned to extend over more than two consecutive nights at that impact classification

It should be noted that the sensitive receivers may have personal circumstances, which means that the approach to specific additional mitigation measures in Table 3 may not be suitable. The Public Liaison Manager has the authority to amend the approach for specific sensitive receivers by taking into account the personal circumstances that may apply.



In accordance with CoA A26(e) and A26(c), the AA will regularly monitor and review the implementation of this OOHW protocol, including the nominated mitigation measures, and will consider and recommend and necessary improvements that may be made to avoid or minimise adverse noise and vibration impacts. This will ensure that appropriate noise and vibration mitigation measures are applied throughout the delivery of the Project. Refer to Section 3.3 of the CEMP for further details on the role and responsibilities of the AA.



## 6. Approval of OOHW not subject to an EPL

Refer to Annexure A for a flow chart of the approval process for OOHW not subject to an EPL.

When it is identified that OOHW are required and are not subject to an EPL, the engineer responsible for the work will submit an OOHW Permit to the JHCPB Environment Team. This OOHW Permit will include details of the proposed activity and justification for the need to carry out the work as OOHW.

Following this, the noise and vibration assessment process as described in Section 4 will be undertaken by a member of the JHCPB Environment Team for the proposed OOHW. The outcomes of the noise and vibration assessment, including relevant management measures, will be forwarded to the JHCPB Environment and Sustainability Manager and Public Liaison Manager, who, in consultation with the AA, will review the level of risk associated with the activity, the predicted impacts and the management measures to be implemented.

The proposed OOHW is classified low risk (in accordance with E77 (d)(i)) if it meets the following criteria:

- 1. Works that generate noise up to the Clearly Audible OOHW classification from Table 3 above, and is over the following duration (as experienced by the receiver):
  - a. Three evenings and night periods in a calendar week with only two consecutive evenings and night periods permitted,
  - b. A maximum of 10 evenings and nights periods in a calendar month.

The effect of the above facilitates two evenings and nights periods in a row and at least one period off before the third period that week. In accordance with CoA E77(d)(i), the Environmental Representative (ER) has the authority to approve low risk OOHW activities in consultation with the AA.

If the duration limitations outlined above cannot be achieved, the proposed OOHW will is classified high risk. In this instance, the assessment of the proposed OOHW and the OOHW Permit will be issued to the Secretary for review and approval.

Applications for 'high risk' work for approval by the Secretary (CoA E77(d)(ii)) will include a noise assessment that comprises either a Construction Noise and Vibration Impact Statement (CNVIS) or noise modelling outputs and relevant management measures. The form of noise assessment required for each application will be determined based on the nature of the works (type, duration etc).

Following approval by the ER (in consultation with the AA) or the Secretary, the approved OOHW Permit will be provided to the relevant construction team by the JHCPB Environment and Sustainability Manager. On receipt of the approved OOHW Permit, any standard and additional mitigation measures that relate to the OOHW will be:

- Implemented prior to OOHW (such as specific conditions that relate to the community),
- Communicated to relevant workforce and site personnel before each shift to introduce/reinforce work restrictions, management measures and expected workforce behaviour, and
- Implemented during OOHW and monitored by the JHCPB Environment Team to confirm/validate the noise predictions.

Prior to, and during the OOHW, the AA will verify that the above approach has been followed and advise opportunities for improvement in accordance with CoA A26(e) and CoA A26(c), respectively.

Following the OOHW, JHCPB will review any lessons learnt and monitoring data to help inform future OOHW activities and mitigation measures and minimise impacts.



### 7. OOHW Stakeholder Consultation and Communication

The Public Liaison Team will use a range of communication tools to provide clear, effective and timely information to the predicted affected sensitive receivers and stakeholders. The method of communication will be chosen based on the nature of works and the potential impacts.

In accordance with CoA E77 (e), copies of OOHW notifications would be provided to DPE and EPA on a monthly basis. As required by the Communication Strategy, these OOHW notifications would also be available on the WestConnex website. All community consultation would be carried out in accordance with the Communication Strategy and as required by this Protocol.

Where required by the CNVG, JHCPB will notify potentially affected sensitive receivers and other stakeholders of planned OOHW. In accordance with the requirements of the Environmental Protection License (EPL), all OOHW notification shall be undertaken not less than 5 calendar days and not more than 14 calendar days before the work is to be carried out. As discussed in Section 4.3, JHCPB will identify appropriate respite periods for OOHW in consultation with the community at each affected location. This consultation will be conducted in accordance with the Communication Strategy and CoA E76. It will include the provision of the following information to affected receivers:

- A schedule of likely out-of-hours work for a period of no less than three (3) months,
- A description of the potential works, location and duration,
- The noise characteristics and likely noise levels of the works, and
- Likely mitigation and management measures.

The outcomes of the community consultation, the identified respite periods and the scheduling of the likely OOHW will be provided to the AA, EPA and the Secretary.



## 8. External Approval Authorities for OOHW

### 8.1. DPE

In accordance with CoA E77 (d)(ii), if the proposed OOHW (that is not subject to an EPL) includes high risk activities (refer to Section 6), approval of the OOHW will be sought from the Secretary.

## 8.2. Environmental Representative and Acoustics Advisor

In accordance with CoA E77 (d)(i), if the proposed OOHW (that is not subject to an EPL) only includes low risk activities (refer to Section 6), the OOHW can be approved by the ER, in consultation with the AA.



## 9. OOHW Monitoring

## 9.1. Noise and Vibration Monitoring

Noise and vibration monitoring of OOHW will be conducted and documented in accordance with the Project's Construction Noise and Vibration Monitoring Program (refer to Annexure B of the NVMP).



### 10. OOHW Exceedances / Non-conformances

### 10.1. Management response

Where monitored noise and vibration levels are found to be above modelling predictions or vibration goals, the following actions will be undertaken:

- Cease the noise and/or vibration generating source which causes the exceedance,
- Confirm the monitored levels are not being impacted by other noise or vibration sources,
- Confirm if the exceedance is due to an uncharacteristically loud/vibratory piece of equipment,
- Identify if the equipment can be swapped out for another piece of equipment or alternative equipment or plant, or if additional mitigation can be included in the site design,
- Confirm that the modelling reflects the actual activity being undertaken.
- Implement other feasible and reasonable measures which may include reducing plant size, modifying time of works, changing operational settings (such as turning off the vibratory function of the machine), and utilising alternative construction methodology or a combination of these,
- Refine the noise modelling assessment process based on the learnings. For example, if noise
  or vibration predictions are lower/higher than expected, OOHW scheduling would be updated
  accordingly to comply with the numbers of nights permitted to be worked per week,
- Continue work where impacts can be reduced, and
- Communicate lessons learnt to relevant personnel.

Previously recorded non-conformances will be considered prior to the approval of further OOHW permits.

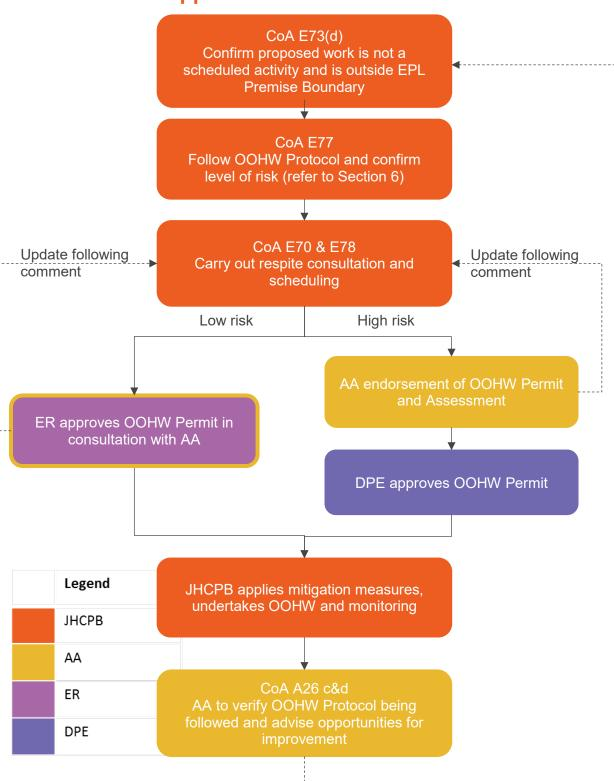
### 10.2. Reporting

Noise and vibration complaints will be reported in accordance with the Project Communication Strategy and any EPL requirements.



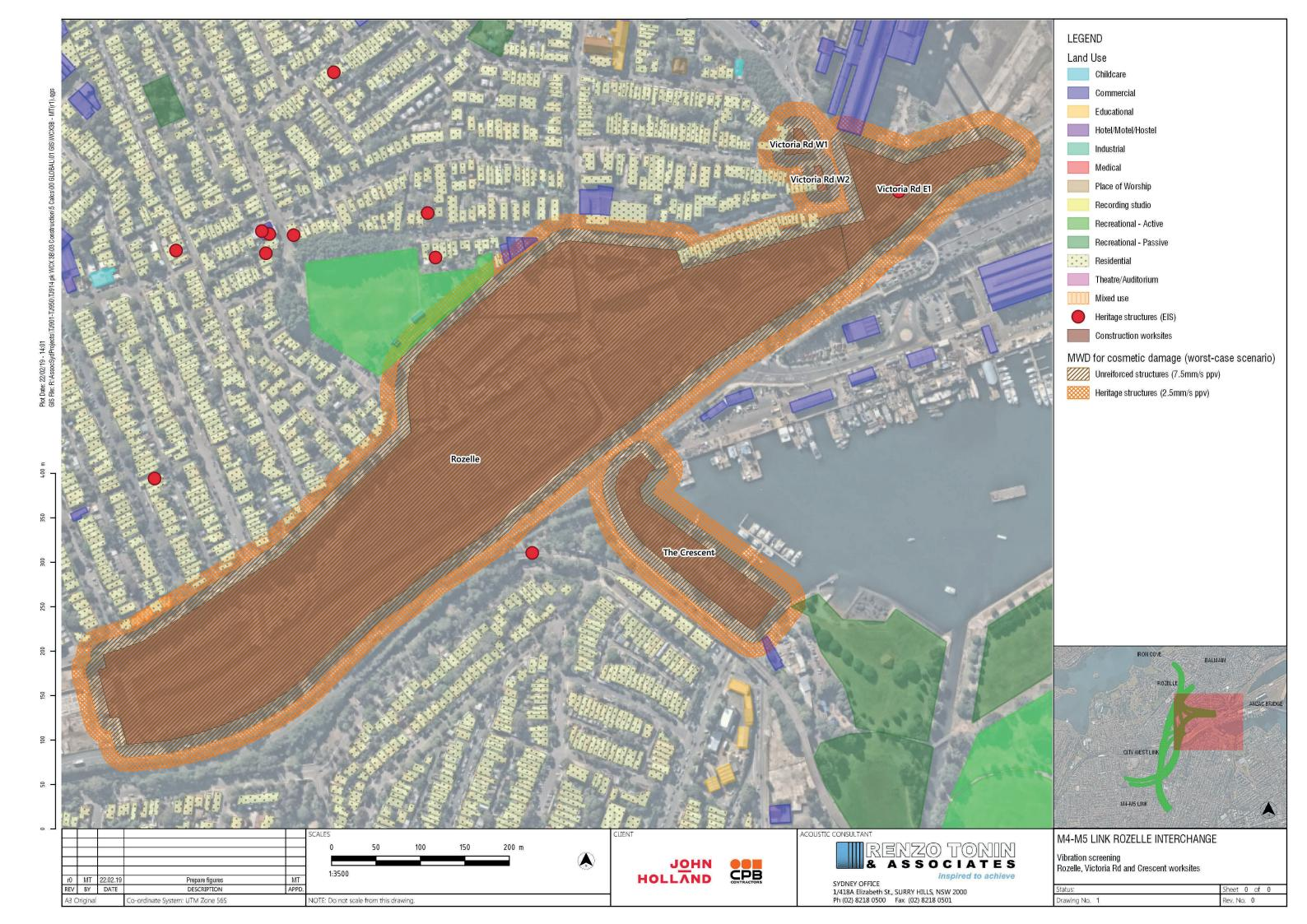
Lessons learnt and monitoring feedback loop

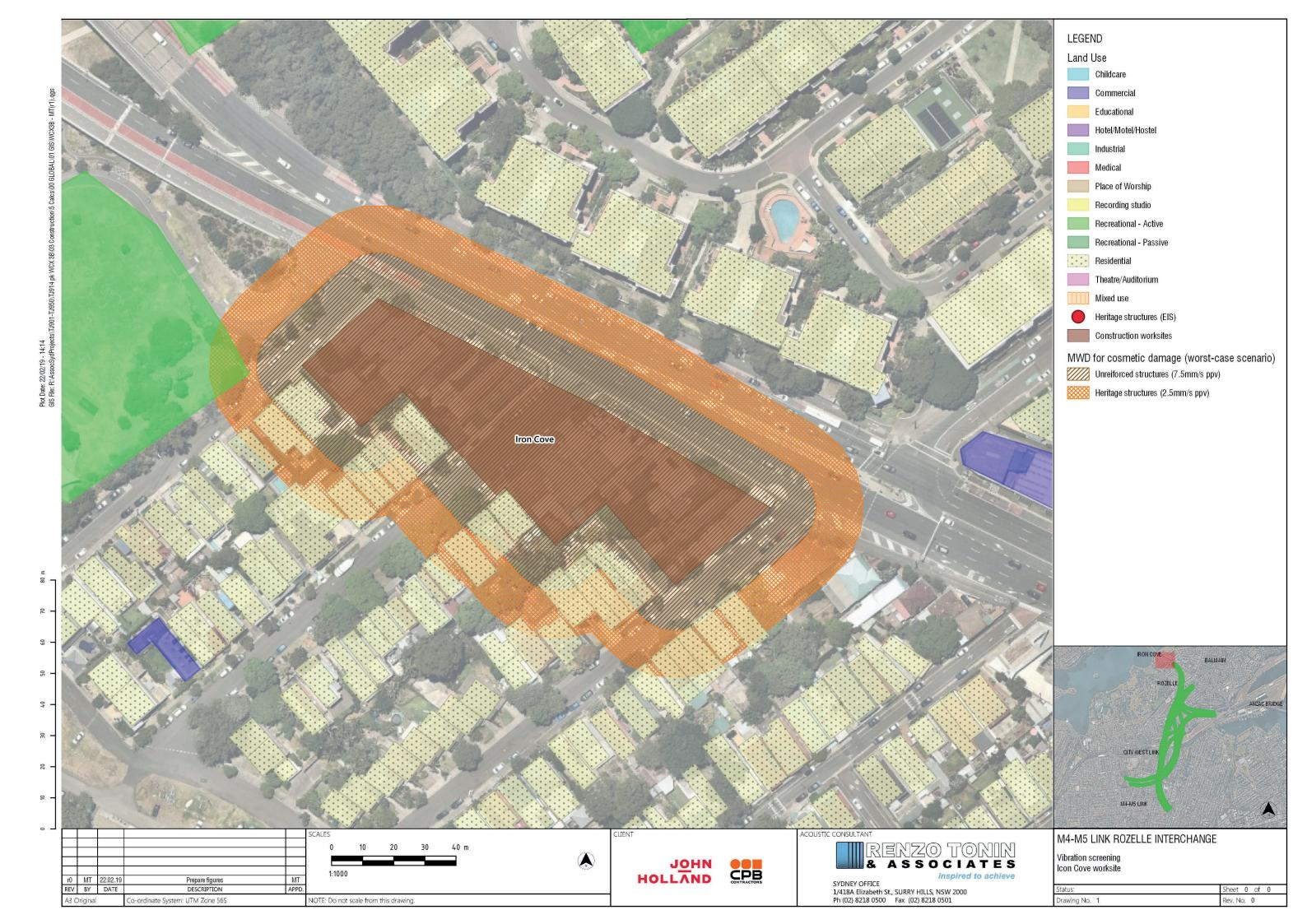
# Annexure A JHCPB Rozelle Interchange OOHW Protocol Approval Flow Chart





# **Annexure E** Vibration Screening Criteria Drawings







# Annexure F Non-residential receivers in study area

Table 23: Non-residential receivers in study area

| RTA_ID | ADDRESS                                  | LAND USE   |
|--------|--|------------|
| 2578   | 36 EVANS STREET BALMAIN 2041             | Childcare  |
| 2595   | 450 BALMAIN ROAD LILYFIELD 2040          | Childcare  |
| 2756   | 19 CECILY STREET LILYFIELD 2040          | Childcare  |
| 3067   | 668 DARLING STREET ROZELLE 2039          | Childcare  |
| 5091   | 5 QUIRK STREET ROZELLE 2039              | Childcare  |
| 5109   | 668 DARLING STREET ROZELLE 2039          | Childcare  |
| 5293   | 75 MOORE STREET LEICHHARDT 2040          | Childcare  |
| 5349   | 10-12 TREVOR STREET LILYFIELD 2040       | Childcare  |
| 5848   | Rozelle Child Care centre                | Childcare  |
| 6951   | 1 COLERIDGE STREET LEICHHARDT 2040       | Childcare  |
| 7253   | 62 STYLES STREET LEICHHARDT 2040         | Childcare  |
| 7704   | 284 BALMAIN ROAD LILYFIELD NSW 2040      | Childcare  |
| 7705   | 15 EMMERICK STREET LILYFIELD NSW 2040    | Childcare  |
| 9465   | 7 THE CRESCENT ANNANDALE NSW 2038        | Childcare  |
| 9964   | 47A TRAFALGAR STREET ANNANDALE NSW 2038  | Childcare  |
| 9965   | 49 JOHNSTON STREET ANNANDALE NSW 2038    | Childcare  |
| 128    | 77-79 VICTORIA ROAD DRUMMOYNE 2047       | Commercial |
| 142    | 36-46 VICTORIA ROAD DRUMMOYNE 2047       | Commercial |
| 145    | 461 Henley Marine Dr, Drummoyne NSW 2047 | Commercial |
| 148    | 19-19A ROSEBY STREET DRUMMOYNE 2047      | Commercial |
| 165    | 39-45 VICTORIA ROAD DRUMMOYNE 2047       | Commercial |
| 174    | 71 VICTORIA ROAD DRUMMOYNE 2047          | Commercial |
| 186    | 19A ROSEBY STREET DRUMMOYNE 2047         | Commercial |
| 223    | 53 VICTORIA ROAD DRUMMOYNE 2047          | Commercial |
| 235    | 73 VICTORIA ROAD DRUMMOYNE 2047          | Commercial |
| 238    | 1 PARK AVENUE DRUMMOYNE 2047             | Commercial |
| 246    | 1 Henley Marine Dr, Drummoyne NSW 2132   | Commercial |
| 247    | 1 Henley Marine Dr, Drummoyne NSW 2132   | Commercial |
| 248    | 19A ROSEBY STREET DRUMMOYNE 2047         | Commercial |
| 249    | 19 ROSEBY STREET DRUMMOYNE 2047          | Commercial |
| 253    | 7 ROSEBERY PLACE BALMAIN 2041            | Commercial |
| 256    | 5 ROSEBERY PLACE BALMAIN 2041            | Commercial |
| 338    | 7 ROSEBERY PLACE BALMAIN 2041            | Commercial |
| 344    | 9 ROSEBERRY BALMAIN 2041                 | Commercial |
| 367    | 73 VICTORIA ROAD ROZELLE 2039            | Commercial |
| 368    | 11 LOUGHLIN STREET ROZELLE 2039          | Commercial |
| 373    | 729 DARLING STREET ROZELLE 2039          | Commercial |
| 388    | 67 VICTORIA ROAD ROZELLE 2039            | Commercial |
| 398    | 29 CRESCENT STREET ROZELLE 2039          | Commercial |
| 448    | 7 FRED STREET LILYFIELD 2040             | Commercial |
| 474    | 718 DARLING STREET ROZELLE 2039          | Commercial |
| 529    | 133 VICTORIA ROAD ROZELLE 2039           | Commercial |
| 546    | 1 WELLINGTON STREET ROZELLE 2039         | Commercial |



| RTA_ID | ADDRESS                             | LAND USE   |
|--------|-------------------------------------|------------|
| 553    | 634 DARLING STREET ROZELLE 2039     | Commercial |
| 592    | 588 DARLING STREET ROZELLE 2039     | Commercial |
| 666    | 651-653 DARLING STREET ROZELLE 2039 | Commercial |
| 795    | 723 DARLING STREET ROZELLE 2039     | Commercial |
| 804    | 669 DARLING STREET ROZELLE 2039     | Commercial |
| 832    | 2 PARK STREET ROZELLE 2039          | Commercial |
| 886    | 24 FRED STREET LILYFIELD 2040       | Commercial |
| 911    | 684 DARLING STREET ROZELLE 2039     | Commercial |
| 922    | 39 CRESCENT STREET ROZELLE 2039     | Commercial |
| 980    | 9 THE CRESCENT ANNANDALE 2038       | Commercial |
| 990    | 59 LILYFIELD ROAD ROZELLE 2039      | Commercial |
| 1017   | 91 EVANS STREET ROZELLE 2039        | Commercial |
| 1022   | 505 BALMAIN ROAD LILYFIELD 2040     | Commercial |
| 1044   | 685 DARLING STREET ROZELLE 2039     | Commercial |
| 1122   | 683 DARLING STREET ROZELLE 2039     | Commercial |
| 1144   | 707 DARLING STREET ROZELLE 2039     | Commercial |
| 1153   | 80 O'NEILL STREET LILYFIELD 2040    | Commercial |
| 1172   | 766 DARLING STREET ROZELLE 2039     | Commercial |
| 1220   | 99 MANSFIELD STREET ROZELLE 2039    | Commercial |
| 1317   | 576 DARLING STREET ROZELLE 2039     | Commercial |
| 1347   | 3 WELLINGTON STREET ROZELLE 2039    | Commercial |
| 1376   | 101 MANSFIELD STREET ROZELLE 2039   | Commercial |
| 1410   | 30 GORDON STREET ROZELLE 2039       | Commercial |
| 1412   | 714-716 DARLING STREET ROZELLE 2039 | Commercial |
| 1482   | 501 BALMAIN ROAD LILYFIELD 2040     | Commercial |
| 1514   | 69 DENISON STREET ROZELLE 2039      | Commercial |
| 1544   | 572 DARLING STREET ROZELLE 2039     | Commercial |
| 1590   | 103 MANSFIELD STREET ROZELLE 2039   | Commercial |
| 1591   | 5 FRED STREET LILYFIELD 2040        | Commercial |
| 1631   | 190 BEATTIE STREET ROZELLE 2039     | Commercial |
| 1726   | 701-703 DARLING STREET ROZELLE 2039 | Commercial |
| 1732   | 605 DARLING STREET ROZELLE 2039     | Commercial |
| 1789   | 688 DARLING STREET ROZELLE 2039     | Commercial |
| 1892   | 128 TERRY STREET ROZELLE 2039       | Commercial |
| 1907   | 4 PARK STREET ROZELLE 2039          | Commercial |
| 1927   | 686 DARLING STREET ROZELLE 2039     | Commercial |
| 1937   | 25 DERBYSHIRE ROAD LEICHHARDT 2040  | Commercial |
| 2000   | 67 DENISON STREET ROZELLE 2039      | Commercial |
| 2042   | 546 DARLING STREET ROZELLE 2039     | Commercial |
| 2055   | 578 DARLING STREET ROZELLE 2039     | Commercial |
| 2066   | 661 DARLING STREET ROZELLE 2039     | Commercial |
| 2067   | 2-8 PARSONS STREET ROZELLE 2039     | Commercial |
| 2144   | 48 VICTORIA ROAD ROZELLE 2039       | Commercial |
| 2158   | 493 BALMAIN ROAD LILYFIELD 2040     | Commercial |
| 2172   | 558 DARLING STREET ROZELLE 2039     | Commercial |



| RTA_ID | ADDRESS                                 | LAND USE   |
|--------|---|------------|
| 2176   | 5 WELLINGTON STREET ROZELLE 2039        | Commercial |
| 2177   | 193 EVANS STREET ROZELLE 2039           | Commercial |
| 2207   | 671 DARLING STREET ROZELLE 2039         | Commercial |
| 2218   | 665 DARLING STREET ROZELLE 2039         | Commercial |
| 2224   | 726 DARLING STREET ROZELLE 2039         | Commercial |
| 2270   | 756 DARLING STREET ROZELLE 2039         | Commercial |
| 2272   | 702 DARLING STREET ROZELLE 2039         | Commercial |
| 2273   | 754 DARLING STREET ROZELLE 2039         | Commercial |
| 2274   | 50-58 EVANS STREET ROZELLE 2039         | Commercial |
| 2281   | 44 HALLORAN STREET LILYFIELD 2040       | Commercial |
| 2323   | 760-762 DARLING STREET ROZELLE 2039     | Commercial |
| 2333   | 17 WELLINGTON STREET ROZELLE 2039       | Commercial |
| 2337   | 709 DARLING STREET ROZELLE 2039         | Commercial |
| 2339   | 27 DERBYSHIRE ROAD LEICHHARDT 2040      | Commercial |
| 2340   | 711 DARLING STREET ROZELLE 2039         | Commercial |
| 2346   | 88-90 LILYFIELD ROAD LILYFIELD 2040     | Commercial |
| 2356   | 731-735 DARLING STREET ROZELLE 2039     | Commercial |
| 2367   | 708 DARLING STREET ROZELLE 2039         | Commercial |
| 2382   | 675 DARLING STREET ROZELLE 2039         | Commercial |
| 2385   | 677 DARLING STREET ROZELLE 2039         | Commercial |
| 2392   | 188-190 VICTORIA ROAD ROZELLE 2039      | Commercial |
| 2408   | 69 VICTORIA ROAD ROZELLE 2039           | Commercial |
| 2409   | 112 VICTORIA ROAD ROZELLE 2039          | Commercial |
| 2427   | 389-391 BALMAIN ROAD LILYFIELD 2040     | Commercial |
| 2430   | 356-358 CATHERINE STREET LILYFIELD 2040 | Commercial |
| 2434   | 36-40 HALLORAN STREET LILYFIELD 2040    | Commercial |
| 2436   | 366 CATHERINE STREET LILYFIELD 2040     | Commercial |
| 2437   | 26-30 HALLORAN STREET LILYFIELD 2040    | Commercial |
| 2438   | 27 MOORE STREET LEICHHARDT 2040         | Commercial |
| 2444   | 469-483 BALMAIN ROAD LILYFIELD 2040     | Commercial |
| 2446   | 17 MOORE STREET LEICHHARDT 2040         | Commercial |
| 2450   | 88-92 PIPER STREET LILYFIELD 2040       | Commercial |
| 2481   | 1-5 MOORE STREET LEICHHARDT 2040        | Commercial |
| 2495   | 87-89 MOORE STREET LEICHHARDT 2040      | Commercial |
| 2508   | 42 ALBERTO STREET LILYFIELD 2040        | Commercial |
| 2509   | 25-27 CRESCENT STREET ROZELLE 2039      | Commercial |
| 2528   | 116 VICTORIA ROAD ROZELLE 2039          | Commercial |
| 2544   | 2 HUTCHINSON STREET ANNANDALE 2038      | Commercial |
| 2546   | 582-584 DARLING STREET ROZELLE 2039     | Commercial |
| 2558   | 190 BEATTIE STREET ROZELLE 2039         | Commercial |
| 2572   | 84-94 MULLENS STREET BALMAIN 2041       | Commercial |
| 2576   | 72-74 MULLENS STREET BALMAIN 2041       | Commercial |
| 2625   | 74 VICTORIA ROAD ROZELLE 2039           | Commercial |
| 2626   | 202 VICTORIA ROAD ROZELLE 2039          | Commercial |
| 2640   | 720 DARLING STREET ROZELLE 2039         | Commercial |



| RTA_ID | ADDRESS                                 | LAND USE   |
|--------|---|------------|
| 2650   | 109 MANSFIELD STREET ROZELLE 2039       | Commercial |
| 2654   | 1-13 PARSONS STREET ROZELLE 2039        | Commercial |
| 2659   | 580 DARLING STREET ROZELLE 2039         | Commercial |
| 2660   | 562 DARLING STREET ROZELLE 2039         | Commercial |
| 2662   | 628-630 DARLING STREET ROZELLE 2039     | Commercial |
| 2663   | 176-184 VICTORIA ROAD ROZELLE 2039      | Commercial |
| 2664   | 679 DARLING STREET ROZELLE 2039         | Commercial |
| 2665   | 138-152 VICTORIA ROAD ROZELLE 2039      | Commercial |
| 2667   | 649 DARLING STREET ROZELLE 2039         | Commercial |
| 2668   | 595 DARLING STREET ROZELLE 2039         | Commercial |
| 2672   | 650 DARLING STREET ROZELLE 2039         | Commercial |
| 2673   | 748 DARLING STREET ROZELLE 2039         | Commercial |
| 2676   | 680-682 DARLING STREET ROZELLE 2039     | Commercial |
| 2680   | 704 DARLING STREET ROZELLE 2039         | Commercial |
| 2681   | 742 DARLING STREET ROZELLE 2039         | Commercial |
| 2683   | 758 DARLING STREET ROZELLE 2039         | Commercial |
| 2684   | 128 VICTORIA ROAD ROZELLE 2039          | Commercial |
| 2685   | 746 DARLING STREET ROZELLE 2039         | Commercial |
| 2686   | 744 DARLING STREET ROZELLE 2039         | Commercial |
| 2690   | 710-712 DARLING STREET ROZELLE 2039     | Commercial |
| 2692   | 740 DARLING STREET ROZELLE 2039         | Commercial |
| 2699   | 53-55 VICTORIA ROAD ROZELLE 2039        | Commercial |
| 2704   | 20 ROBERT STREET ROZELLE 2039           | Commercial |
| 2709   | 632 DARLING STREET ROZELLE 2039         | Commercial |
| 2711   | 107 MANSFIELD STREET ROZELLE 2039       | Commercial |
| 2712   | 154-156 VICTORIA ROAD ROZELLE 2039      | Commercial |
| 2713   | 655-657 DARLING STREET ROZELLE 2039     | Commercial |
| 2716   | 693-695 DARLING STREET ROZELLE 2039     | Commercial |
| 2718   | 618 DARLING STREET ROZELLE 2039         | Commercial |
| 2719   | 616 DARLING STREET ROZELLE 2039         | Commercial |
| 2720   | 681 DARLING STREET ROZELLE 2039         | Commercial |
| 2751   | 1 PROSPER LANE ROZELLE 2039             | Commercial |
| 2763   | 753-755 DARLING STREET ROZELLE 2039     | Commercial |
| 2764   | 36 LONSDALE STREET LILYFIELD 2040       | Commercial |
| 2768   | 22 FRED STREET LILYFIELD 2040           | Commercial |
| 2769   | 138 EVANS STREET ROZELLE 2039           | Commercial |
| 2778   | 1 WHITE STREET LILYFIELD 2040           | Commercial |
| 2794   | 612 DARLING STREET ROZELLE 2039         | Commercial |
| 2795   | 612A DARLING STREET ROZELLE 2039        | Commercial |
| 2804   | 230 BALMAIN ROAD LEICHHARDT 2040        | Commercial |
| 2807   | 126 TERRY STREET ROZELLE 2039           | Commercial |
| 2826   | 360-362 CATHERINE STREET LILYFIELD 2040 | Commercial |
| 2832   | 21 JAMES CRAIG ROAD ROZELLE 2039        | Commercial |
| 2853   | 1 JAMES CRAIG ROAD ROZELLE 2039         | Commercial |
| 2855   | 37 JAMES CRAIG ROAD ROZELLE 2039        | Commercial |



| RTA_ID | ADDRESS                             | LAND USE   |
|--------|-------------------------------------|------------|
| 2856   | 9 JAMES CRAIG ROAD ROZELLE 2039     | Commercial |
| 2857   | 13 JAMES CRAIG ROAD ROZELLE 2039    | Commercial |
| 2858   | 5 JAMES CRAIG ROAD ROZELLE 2039     | Commercial |
| 2859   | 2 JAMES CRAIG ROAD ROZELLE 2039     | Commercial |
| 2871   | 6-8 WATERLOO STREET ROZELLE 2039    | Commercial |
| 2872   | 26 PARSONS STREET ROZELLE 2039      | Commercial |
| 2873   | 568 DARLING STREET ROZELLE 2039     | Commercial |
| 2879   | 96-102 VICTORIA ROAD ROZELLE 2039   | Commercial |
| 2899   | 57-59 VICTORIA ROAD ROZELLE 2039    | Commercial |
| 2903   | 165 VICTORIA ROAD ROZELLE 2039      | Commercial |
| 2904   | 620-622 DARLING STREET ROZELLE 2039 | Commercial |
| 2909   | 15 THE CRESCENT ANNANDALE 2038      | Commercial |
| 2912   | 35 MOORE STREET LEICHHARDT 2040     | Commercial |
| 2913   | 111 MOORE STREET LEICHHARDT 2040    | Commercial |
| 2914   | 111 MOORE STREET LEICHHARDT 2040    | Commercial |
| 2915   | 99 MOORE STREET LEICHHARDT 2040     | Commercial |
| 2916   | 87-89 MOORE STREET LEICHHARDT 2040  | Commercial |
| 2927   | 722-724 DARLING STREET ROZELLE 2039 | Commercial |
| 2930   | 138-152 VICTORIA ROAD ROZELLE 2039  | Commercial |
| 2931   | 753-755 DARLING STREET ROZELLE 2039 | Commercial |
| 2934   | 753-755 DARLING STREET ROZELLE 2039 | Commercial |
| 2939   | 71 EVANS STREET ROZELLE 2039        | Commercial |
| 2943   | 586 DARLING STREET ROZELLE 2039     | Commercial |
| 2957   | 699 DARLING STREET ROZELLE 2039     | Commercial |
| 2961   | 22 ROBERT STREET ROZELLE 2039       | Commercial |
| 2962   | 18 ROBERT STREET ROZELLE 2039       | Commercial |
| 2963   | 24 ROBERT STREET ROZELLE 2039       | Commercial |
| 2964   | 26 ROBERT STREET ROZELLE 2039       | Commercial |
| 2966   | 28 ROBERT STREET ROZELLE 2039       | Commercial |
| 2986   | 36 JAMES CRAIG ROAD ROZELLE 2039    | Commercial |
| 2990   | 127 VICTORIA ROAD ROZELLE 2039      | Commercial |
| 2992   | 87 VICTORIA ROAD ROZELLE 2039       | Commercial |
| 2994   | 9 FRED STREET LILYFIELD 2040        | Commercial |
| 2995   | 597 DARLING STREET ROZELLE 2039     | Commercial |
| 2998   | 586 DARLING STREET ROZELLE 2039     | Commercial |
| 3032   | 9 FRED STREET LILYFIELD 2040        | Commercial |
| 3034   | 9 FRED STREET LILYFIELD 2040        | Commercial |
| 3037   | 165 VICTORIA ROAD ROZELLE 2039      | Commercial |
| 3040   | 165 VICTORIA ROAD ROZELLE 2039      | Commercial |
| 3054   | 59 LILYFIELD ROAD ROZELLE 2039      | Commercial |
| 3075   | 176-184 VICTORIA ROAD ROZELLE 2039  | Commercial |
| 3078   | 636 DARLING STREET ROZELLE 2039     | Commercial |
| 3079   | 53-55 VICTORIA ROAD ROZELLE 2039    | Commercial |
| 3081   | 1-13 PARSONS STREET ROZELLE 2039    | Commercial |
| 3084   | 1-13 PARSONS STREET ROZELLE 2039    | Commercial |



| RTA_ID | ADDRESS                               | LAND USE   |
|--------|---------------------------------------|------------|
| 3091   | 756 DARLING STREET ROZELLE 2039       | Commercial |
| 3092   | 738 DARLING STREET ROZELLE 2039       | Commercial |
| 3093   | 780 DARLING STREET ROZELLE 2039       | Commercial |
| 3102   | 599 DARLING STREET ROZELLE 2039       | Commercial |
| 3104   | 608 DARLING STREET ROZELLE 2039       | Commercial |
| 3114   | 140 EVANS STREET ROZELLE 2039         | Commercial |
| 3159   | 33 JAMES CRAIG ROAD ROZELLE 2039      | Commercial |
| 3160   | Lot 10, SOMMERVILLE ROAD ROZELLE 2039 | Commercial |
| 3161   | Lot 10, SOMMERVILLE ROAD ROZELLE 2039 | Commercial |
| 3162   | Lot 10, SOMMERVILLE ROAD ROZELLE 2039 | Commercial |
| 3163   | Lot 10, SOMMERVILLE ROAD ROZELLE 2039 | Commercial |
| 3164   | Lot 10, SOMMERVILLE ROAD ROZELLE 2039 | Commercial |
| 3165   | Lot 10, SOMMERVILLE ROAD ROZELLE 2039 | Commercial |
| 3196   | 88-92 PIPER STREET LILYFIELD 2040     | Commercial |
| 3201   | 5 WHITE STREET LILYFIELD 2040         | Commercial |
| 3204   | 88-90 LILYFIELD ROAD LILYFIELD 2040   | Commercial |
| 3205   | 35 MOORE STREET LEICHHARDT 2040       | Commercial |
| 3218   | 21 JAMES CRAIG ROAD ROZELLE 2039      | Commercial |
| 3219   | 1 JAMES CRAIG ROAD ROZELLE 2039       | Commercial |
| 3221   | 2 MARITIME COURT ROZELLE 2039         | Commercial |
| 3362   | 17 MANSFIELD STREET ROZELLE 2039      | Commercial |
| 3363   | 4-26 MANSFIELD STREET ROZELLE 2039    | Commercial |
| 3364   | 4-26 MANSFIELD STREET ROZELLE 2039    | Commercial |
| 3365   | 2 MANSFIELD STREET ROZELLE 2039       | Commercial |
| 3366   | 4-26 MANSFIELD STREET ROZELLE 2039    | Commercial |
| 3618   | 1 DALGAL WAY FOREST LODGE 2037        | Commercial |
| 3718   | 697 DARLING STREET ROZELLE 2039       | Commercial |
| 3727   | 727 DARLING STREET ROZELLE 2039       | Commercial |
| 3757   | 364 CATHERINE STREET LILYFIELD 2040   | Commercial |
| 3773   | 4 ALFRED STREET LILYFIELD 2040        | Commercial |
| 3795   | 643 DARLING STREET ROZELLE 2039       | Commercial |
| 3799   | 47 WELLINGTON STREET ROZELLE 2039     | Commercial |
| 3806   | 600 DARLING STREET ROZELLE 2039       | Commercial |
| 3827   | 687 DARLING STREET ROZELLE 2039       | Commercial |
| 3876   | 691 DARLING STREET ROZELLE 2039       | Commercial |
| 3878   | 776-778 DARLING STREET ROZELLE 2039   | Commercial |
| 3915   | 72B VICTORIA ROAD ROZELLE 2039        | Commercial |
| 3928   | 4 WHITE STREET LILYFIELD 2040         | Commercial |
| 3961   | 689 DARLING STREET ROZELLE 2039       | Commercial |
| 3988   | 142A MULLENS STREET ROZELLE 2039      | Commercial |
| 4031   | 119 VICTORIA ROAD ROZELLE 2039        | Commercial |
| 4041   | 487 BALMAIN ROAD LILYFIELD 2040       | Commercial |
| 4087   | 368 CATHERINE STREET LILYFIELD 2040   | Commercial |
| 4174   | 10-16 PARSONS STREET ROZELLE 2039     | Commercial |
| 4200   | 489 BALMAIN ROAD LILYFIELD 2040       | Commercial |



| RTA_ID | ADDRESS                              | LAND USE   |
|--------|--------------------------------------|------------|
| 4203   | 706 DARLING STREET ROZELLE 2039      | Commercial |
| 4254   | 7 MOORE STREET LEICHHARDT 2040       | Commercial |
| 4315   | 659 DARLING STREET ROZELLE 2039      | Commercial |
| 4376   | 610 DARLING STREET ROZELLE 2039      | Commercial |
| 4387   | 370 CATHERINE STREET LILYFIELD 2040  | Commercial |
| 4476   | 106 MULLENS STREET BALMAIN 2041      | Commercial |
| 4512   | 1 CRYSTAL STREET ROZELLE 2039        | Commercial |
| 4548   | 780 DARLING STREET ROZELLE 2039      | Commercial |
| 4596   | 485 BALMAIN ROAD LILYFIELD 2040      | Commercial |
| 4629   | 29 MOORE STREET LEICHHARDT 2040      | Commercial |
| 4630   | 61 LILYFIELD ROAD ROZELLE 2039       | Commercial |
| 4637   | 5 WHITE STREET LILYFIELD 2040        | Commercial |
| 4707   | 15 MOORE STREET LEICHHARDT 2040      | Commercial |
| 4720   | 1 CHARLOTTE STREET LILYFIELD 2040    | Commercial |
| 4740   | 778 DARLING STREET ROZELLE 2039      | Commercial |
| 4741   | 45 VICTORIA ROAD ROZELLE 2039        | Commercial |
| 4761   | 503A BALMAIN ROAD LILYFIELD 2040     | Commercial |
| 4768   | 71 VICTORIA ROAD ROZELLE 2039        | Commercial |
| 4792   | 614 DARLING STREET ROZELLE 2039      | Commercial |
| 4813   | 186A VICTORIA ROAD ROZELLE 2039      | Commercial |
| 4913   | 43 MERTON STREET ROZELLE 2039        | Commercial |
| 4933   | 570A DARLING STREET ROZELLE 2039     | Commercial |
| 4949   | 608 DARLING STREET ROZELLE 2039      | Commercial |
| 4973   | 354 CATHERINE STREET LILYFIELD 2040  | Commercial |
| 5046   | 349 CATHERINE STREET LILYFIELD 2040  | Commercial |
| 5077   | 87 VICTORIA ROAD ROZELLE 2039        | Commercial |
| 5105   | 673 DARLING STREET ROZELLE 2039      | Commercial |
| 5111   | 624 DARLING STREET ROZELLE 2039      | Commercial |
| 5131   | 31 WHITE STREET LILYFIELD 2040       | Commercial |
| 5157   | 39 TERRY STREET ROZELLE 2039         | Commercial |
| 5188   | 347 CATHERINE STREET LILYFIELD 2040  | Commercial |
| 5214   | 126 VICTORIA ROAD ROZELLE 2039       | Commercial |
| 5236   | 713 DARLING STREET ROZELLE 2039      | Commercial |
| 5248   | 606 DARLING STREET ROZELLE 2039      | Commercial |
| 5269   | 56 LAMB STREET LILYFIELD 2040        | Commercial |
| 5273   | 491 BALMAIN ROAD LILYFIELD 2040      | Commercial |
| 5284   | 23-25 PERCIVAL STREET LILYFIELD 2040 | Commercial |
| 5329   | 747 DARLING STREET ROZELLE 2039      | Commercial |
| 5333   | 51 JUSTIN STREET LILYFIELD 2040      | Commercial |
| 5356   | 32 HALLORAN STREET LILYFIELD 2040    | Commercial |
| 5381   | 737 DARLING STREET ROZELLE 2039      | Commercial |
| 5402   | 61 VICTORIA ROAD ROZELLE 2039        | Commercial |
| 5414   | 672 DARLING STREET ROZELLE 2039      | Commercial |
| 5432   | 745 DARLING STREET ROZELLE 2039      | Commercial |
| 5435   | 121 VICTORIA ROAD ROZELLE 2039       | Commercial |



| RTA_ID | ADDRESS                                      | LAND USE   |
|--------|--|------------|
| 5515   | 719 DARLING STREET ROZELLE 2039              | Commercial |
| 5527   | 721 DARLING STREET ROZELLE 2039              | Commercial |
| 5573   | 575 DARLING STREET ROZELLE 2039              | Commercial |
| 5658   | 574 DARLING STREET ROZELLE 2039              | Commercial |
| 5659   | 130 VICTORIA ROAD ROZELLE 2039               | Commercial |
| 5697   | 76 VICTORIA ROAD ROZELLE 2039                | Commercial |
| 5717   | 137 VICTORIA ROAD ROZELLE 2039               | Commercial |
| 5845   | 33 CLUBB STREET ROZELLE 2039                 | Commercial |
| 5859   | Power Station on MANNING STREET ROZELLE 2039 | Commercial |
| 5865   | 19A ROSEBY STREET DRUMMOYNE 2047             | Commercial |
| 5866   | 29-31 JAMES CRAIG ROAD ROZELLE 2039          | Commercial |
| 5892   | 61 ANNANDALE STREET ANNANDALE 2038           | Commercial |
| 6003   | 58 MOORE STREET LEICHHARDT 2040              | Commercial |
| 6107   | 69 JOHN STREET LEICHHARDT 2040               | Commercial |
| 6121   | 139A YOUNG STREET ANNANDALE 2038             | Commercial |
| 6142   | 214 CATHERINE STREET LEICHHARDT 2040         | Commercial |
| 6187   | 137 CATHERINE STREET LEICHHARDT 2040         | Commercial |
| 6198   | 4 HILL STREET LEICHHARDT 2040                | Commercial |
| 6271   | 20 MOORE STREET LEICHHARDT 2040              | Commercial |
| 6318   | 2 STANLEY STREET LEICHHARDT 2040             | Commercial |
| 6322   | 124 CATHERINE STREET LEICHHARDT 2040         | Commercial |
| 6388   | 216A CATHERINE STREET LEICHHARDT 2040        | Commercial |
| 6428   | 141 CATHERINE STREET LEICHHARDT 2040         | Commercial |
| 6478   | 139 CATHERINE STREET LEICHHARDT 2040         | Commercial |
| 6583   | 163 CATHERINE STREET LEICHHARDT 2040         | Commercial |
| 6595   | 135 CATHERINE STREET LEICHHARDT 2040         | Commercial |
| 6634   | 39 COLLINS STREET ANNANDALE 2038             | Commercial |
| 6651   | 42 MOORE STREET LEICHHARDT 2040              | Commercial |
| 6773   | 50 MOORE STREET LEICHHARDT 2040              | Commercial |
| 6783   | 48-50 MOORE STREET LEICHHARDT 2040           | Commercial |
| 6787   | 233 CATHERINE STREET LEICHHARDT 2040         | Commercial |
| 6789   | 42-48 JOHN STREET LEICHHARDT 2040            | Commercial |
| 6811   | 71 JOHN STREET LEICHHARDT 2040               | Commercial |
| 6824   | 131 CATHERINE STREET LEICHHARDT 2040         | Commercial |
| 6835   | 129 CATHERINE STREET LEICHHARDT 2040         | Commercial |
| 6846   | 21 COLLINS STREET ANNANDALE 2038             | Commercial |
| 6849   | 122 YOUNG STREET ANNANDALE 2038              | Commercial |
| 6858   | 102 BOOTH STREET ANNANDALE 2038              | Commercial |
| 6981   | 3 HILL STREET LEICHHARDT 2040                | Commercial |
| 7073   | 21 HILL STREET LEICHHARDT 2040               | Commercial |
| 7124   | 133 BALMAIN ROAD LEICHHARDT 2040             | Commercial |
| 7129   | 227 CATHERINE STREET LEICHHARDT 2040         | Commercial |
| 7130   | 50-54 JOHN STREET LEICHHARDT 2040            | Commercial |
| 7146   | 229 CATHERINE STREET LEICHHARDT 2040         | Commercial |
| 7179   | 57-61 JOHN STREET LEICHHARDT 2040            | Commercial |



| RTA_ID | ADDRESS                                 | LAND USE   |
|--------|---|------------|
| 7189   | 29 DERBYSHIRE ROAD LEICHHARDT 2040      | Commercial |
| 7227   | 118 JOHNSTON STREET ANNANDALE 2038      | Commercial |
| 7230   | 207 NORTON STREET LEICHHARDT NSW 2040   | Commercial |
| 7233   | 47-55 JOHN STREET LEICHHARDT 2040       | Commercial |
| 7234   | 1 HILL STREET LEICHHARDT 2040           | Commercial |
| 7235   | 9 HILL STREET LEICHHARDT 2040           | Commercial |
| 7247   | 21-35 JOHN STREET LEICHHARDT 2040       | Commercial |
| 7254   | 129-131 BALMAIN ROAD LEICHHARDT 2040    | Commercial |
| 7256   | 145 BALMAIN ROAD LEICHHARDT 2040        | Commercial |
| 7260   | 56-72 JOHN STREET LEICHHARDT 2040       | Commercial |
| 7266   | 155-157 BALMAIN ROAD LEICHHARDT 2040    | Commercial |
| 7267   | 44-46 MOORE STREET LEICHHARDT 2040      | Commercial |
| 7271   | 56 MOORE STREET LEICHHARDT 2040         | Commercial |
| 7276   | 60 MOORE STREET LEICHHARDT 2040         | Commercial |
| 7297   | 133 CATHERINE STREET LEICHHARDT 2040    | Commercial |
| 7314   | 54 MOORE STREET LEICHHARDT 2040         | Commercial |
| 7315   | 266 CATHERINE STREET LEICHHARDT 2040    | Commercial |
| 7317   | 8-16 MOORE STREET LEICHHARDT 2040       | Commercial |
| 7323   | 133 BALMAIN ROAD LEICHHARDT 2040        | Commercial |
| 7326   | 229 CATHERINE STREET LEICHHARDT 2040    | Commercial |
| 7332   | 29 DERBYSHIRE ROAD LEICHHARDT 2040      | Commercial |
| 7360   | 4 MARY STREET LILYFIELD NSW 2040        | Commercial |
| 7361   | 33 PERRY STREET LILYFIELD NSW 2040      | Commercial |
| 7362   | 35 PERRY STREET LILYFIELD NSW 2040      | Commercial |
| 7363   | 65 - 67 PERRY STREET LILYFIELD NSW 2040 | Commercial |
| 7364   | 38 FRAZER STREET LILYFIELD NSW 2040     | Commercial |
| 7372   | 1 - 3 GLOVER STREET LILYFIELD NSW 2040  | Commercial |
| 7404   | 63 PERRY STREET LILYFIELD NSW 2040      | Commercial |
| 7696   | 170 LILYFIELD ROAD LILYFIELD NSW 2040   | Commercial |
| 7697   | 207 LILYFIELD ROAD LILYFIELD NSW 2040   | Commercial |
| 7698   | 209 LILYFIELD ROAD LILYFIELD NSW 2040   | Commercial |
| 7699   | 211 LILYFIELD ROAD LILYFIELD NSW 2040   | Commercial |
| 7700   | 287 NORTON STREET LILYFIELD NSW 2040    | Commercial |
| 7701   | 215 LILYFIELD ROAD LILYFIELD NSW 2040   | Commercial |
| 7702   | 215 LILYFIELD ROAD LILYFIELD NSW 2040   | Commercial |
| 7703   | 158 LILYFIELD ROAD LILYFIELD NSW 2040   | Commercial |
| 7910   | 40 HENRY STREET LEICHHARDT NSW 2040     | Commercial |
| 7911   | 271 NORTON STREET LEICHHARDT NSW 2040   | Commercial |
| 7944   | 322 NORTON STREET LEICHHARDT NSW 2040   | Commercial |
| 7945   | 298 NORTON STREET LEICHHARDT NSW 2040   | Commercial |
| 7946   | 286 NORTON STREET LEICHHARDT NSW 2040   | Commercial |
| 7947   | 124 JAMES STREET LEICHHARDT NSW 2040    | Commercial |
| 7949   | 43 HUBERT STREET LEICHHARDT NSW 2040    | Commercial |
| 7950   | 2 HUBERT STREET LEICHHARDT NSW 2040     | Commercial |
| 8007   | 326 NORTON STREET LEICHHARDT NSW 2040   | Commercial |



| RTA_ID | ADDRESS                                      | LAND USE   |
|--------|--|------------|
| 8009   | 332 NORTON STREET LEICHHARDT NSW 2040        | Commercial |
| 8012   | 324 NORTON STREET LEICHHARDT NSW 2040        | Commercial |
| 8274   | 6 WILLIAM STREET LEICHHARDT NSW 2040         | Commercial |
| 8275   | 280 NORTON STREET LEICHHARDT NSW 2040        | Commercial |
| 8276   | 270 NORTON STREET LEICHHARDT NSW 2040        | Commercial |
| 8277   | 278 NORTON STREET LEICHHARDT NSW 2040        | Commercial |
| 8278   | 79 ALLEN STREET LEICHHARDT NSW 2040          | Commercial |
| 8279   | 81 ALLEN STREET LEICHHARDT NSW 2040          | Commercial |
| 8280   | 1 ATHOL STREET LEICHHARDT NSW 2040           | Commercial |
| 8281   | 40-76 WILLIAM STREET LEICHHARDT NSW 2040     | Commercial |
| 8282   | 159 ALLEN STREET LEICHHARDT NSW 2040         | Commercial |
| 8283   | 141 ALLEN STREET LEICHHARDT NSW 2040         | Commercial |
| 8284   | 81 ALLEN STREET LEICHHARDT NSW 2040          | Commercial |
| 8382   | 216 NORTON STREET LEICHHARDT NSW 2040        | Commercial |
| 8397   | 43 JAMES STREET LEICHHARDT NSW 2040          | Commercial |
| 8409   | 248 NORTON STREET LEICHHARDT NSW 2040        | Commercial |
| 8410   | 220A NORTON STREET LEICHHARDT NSW 2040       | Commercial |
| 8749   | 11 ORANGE GROVE PLAZA LILYFIELD NSW 2040     | Commercial |
| 8750   | 331 BALMAIN ROAD LILYFIELD NSW 2040          | Commercial |
| 8751   | 2 HELENA STREET LILYFIELD NSW 2040           | Commercial |
| 8752   | 311 BALMAIN ROAD LILYFIELD NSW 2040          | Commercial |
| 8781   | 7 ORANGE GROVE PLAZA LILYFIELD NSW 2040      | Commercial |
| 8799   | 9 ORANGE GROVE PLAZA LILYFIELD NSW 2040      | Commercial |
| 8837   | 293 ANNANDALE STREET ANNANDALE NSW 2038      | Commercial |
| 8838   | 291 ANNANDALE STREET ANNANDALE NSW 2038      | Commercial |
| 8840   | 295 ANNANDALE STREET ANNANDALE NSW 2038      | Commercial |
| 8841   | 248 JOHNSTON STREET ANNANDALE NSW 2038       | Commercial |
| 8975   | 189 JOHNSTON STREET ANNANDALE NSW 2038       | Commercial |
| 8976   | 124 - 126 JOHNSTON STREET ANNANDALE NSW 2038 | Commercial |
| 8977   | 119 BOOTH STREET ANNANDALE NSW 2038          | Commercial |
| 8978   | 127 BOOTH STREET ANNANDALE NSW 2038          | Commercial |
| 8979   | 117 JOHNSTON STREET ANNANDALE NSW 2038       | Commercial |
| 8980   | 91 BOOTH STREET ANNANDALE NSW 2038           | Commercial |
| 8981   | 85 BOOTH STREET ANNANDALE NSW 2038           | Commercial |
| 8982   | 89 BOOTH STREET ANNANDALE NSW 2038           | Commercial |
| 8983   | 87 BOOTH STREET ANNANDALE NSW 2038           | Commercial |
| 8984   | 93 - 97 BOOTH STREET ANNANDALE NSW 2038      | Commercial |
| 8985   | 107 JOHNSTON STREET ANNANDALE NSW 2038       | Commercial |
| 8986   | 88 VIEW STREET ANNANDALE NSW 2038            | Commercial |
| 8987   | 225 ANNANDALE STREET ANNANDALE NSW 2038      | Commercial |
| 8988   | 101 - 105 BOOTH STREET ANNANDALE NSW 2038    | Commercial |
| 8989   | 216 ANNANDALE STREET ANNANDALE NSW 2038      | Commercial |
| 8990   | 113 JOHNSTON STREET ANNANDALE NSW 2038       | Commercial |
| 8991   | 111 JOHNSTON STREET ANNANDALE NSW 2038       | Commercial |
| 8992   | 123 JOHNSTON STREET ANNANDALE NSW 2038       | Commercial |



| RTA_ID | ADDRESS                                   | LAND USE   |
|--------|---|------------|
| 8993   | 131 BOOTH STREET ANNANDALE NSW 2038       | Commercial |
| 8994   | 101 - 105 BOOTH STREET ANNANDALE NSW 2038 | Commercial |
| 8995   | 129 BOOTH STREET ANNANDALE NSW 2038       | Commercial |
| 8996   | 115 - 117 BOOTH STREET ANNANDALE NSW 2038 | Commercial |
| 8997   | 115 JOHNSTON STREET ANNANDALE NSW 2038    | Commercial |
| 8998   | 182 JOHNSTON STREET ANNANDALE NSW 2038    | Commercial |
| 8999   | 153 BOOTH STREET ANNANDALE NSW 2038       | Commercial |
| 9320   | 125 JOHNSTON STREET ANNANDALE NSW 2038    | Commercial |
| 9437   | 233-235 NELSON STREET ANNANDALE NSW 2038  | Commercial |
| 9441   | 35 BOOTH STREET ANNANDALE NSW 2038        | Commercial |
| 9455   | 221 ANNANDALE STREET ANNANDALE NSW 2038   | Commercial |
| 9463   | 233 JOHNSTON STREET ANNANDALE NSW 2038    | Commercial |
| 9464   | 211 JOHNSTON STREET ANNANDALE NSW 2038    | Commercial |
| 9466   | 1 THE CRESCENT ANNANDALE NSW 2038         | Commercial |
| 9829   | 92 - 94 LILYFIELD ROAD ROZELLE NSW 2039   | Commercial |
| 9830   | 19 BURT STREET ROZELLE NSW 2039           | Commercial |
| 9833   | 41 JAMES CRAIG ROAD ROZELLE NSW 2039      | Commercial |
| 9848   | 140 BANK STREET PYRMONT NSW 2009          | Commercial |
| 9849   | 1 BANK STREET PYRMONT NSW 2009            | Commercial |
| 9850   | 58 BOWMAN STREET PYRMONT NSW 2009         | Commercial |
| 9851   | 58 BOWMAN STREET PYRMONT NSW 2009         | Commercial |
| 9852   | 1 SAUNDERS STREET PYRMONT NSW 2009        | Commercial |
| 9853   | 33 SAUNDERS STREET PYRMONT NSW 2009       | Commercial |
| 9854   | 35 SAUNDERS STREET PYRMONT NSW 2009       | Commercial |
| 9859   | 56 BOWMAN STREET PYRMONT NSW 2009         | Commercial |
| 9888   | 35 CLUBB STREET ROZELLE NSW 2039          | Commercial |
| 9894   | 303 BALMAIN ROAD LILYFIELD NSW 2040       | Commercial |
| 9895   | 17 FREDBERT STREET LILYFIELD NSW 2040     | Commercial |
| 9909   | 17 FREDBERT STREET LILYFIELD NSW 2040     | Commercial |
| 9910   | 2 WHARF ROAD LILYFIELD NSW 2040           | Commercial |
| 9914   | 407 BALMAIN ROAD LILYFIELD NSW 2040       | Commercial |
| 9915   | 303 BALMAIN ROAD LILYFIELD NSW 2040       | Commercial |
| 9917   | 407 BALMAIN ROAD LILYFIELD NSW 2040       | Commercial |
| 9918   | 303 BALMAIN ROAD LILYFIELD NSW 2040       | Commercial |
| 9919   | 303 BALMAIN ROAD LILYFIELD NSW 2040       | Commercial |
| 9920   | 303 BALMAIN ROAD LILYFIELD NSW 2040       | Commercial |
| 9921   | 407 BALMAIN ROAD LILYFIELD NSW 2040       | Commercial |
| 9925   | 303 BALMAIN ROAD LILYFIELD NSW 2040       | Commercial |
| 9942   | 331 BALMAIN ROAD LILYFIELD NSW 2040       | Commercial |
| 9944   | 14 FRED LANE LILYFIELD NSW 2040           | Commercial |
| 9951   | 36 BOOTH STREET ANNANDALE NSW 2038        | Commercial |
| 9952   | 16 BOOTH STREET ANNANDALE NSW 2038        | Commercial |
| 9953   | 14 BOOTH STREET ANNANDALE NSW 2038        | Commercial |
| 9954   | 68 - 70 BOOTH STREET ANNANDALE NSW 2038   | Commercial |
| 9956   | 12 BOOTH STREET ANNANDALE NSW 2038        | Commercial |



| RTA_ID | ADDRESS                                    | LAND USE    |
|--------|--|-------------|
| 9957   | 18-22 BOOTH STREET ANNANDALE NSW 2038      | Commercial  |
| 9958   | 77 NELSON STREET ANNANDALE NSW 2038        | Commercial  |
| 9960   | 8 BOOTH STREET ANNANDALE NSW 2038          | Commercial  |
| 9961   | 63 JOHNSTON STREET ANNANDALE NSW 2038      | Commercial  |
| 9966   | 81 JOHNSTON STREET ANNANDALE NSW 2038      | Commercial  |
| 9975   | 110 TRAFALGAR STREET ANNANDALE NSW 2038    | Commercial  |
| 9979   | 85 JOHNSTON LANE ANNANDALE NSW 2038        | Commercial  |
| 9980   | 77 - 79 JOHNSTON STREET ANNANDALE NSW 2038 | Commercial  |
| 9981   | 81 JOHNSTON STREET ANNANDALE NSW 2038      | Commercial  |
| 10013  | 82 NELSON STREET ANNANDALE NSW 2038        | Commercial  |
| 10050  | 75 NELSON STREET ANNANDALE NSW 2038        | Commercial  |
| 10060  | 5 ALBION STREET ANNANDALE NSW 2038         | Commercial  |
| 10102  | 23 NELSON STREET ANNANDALE NSW 2038        | Commercial  |
| 10151  | 9 ALBION STREET ANNANDALE NSW 2038         | Commercial  |
| 10166  | 22 NELSON STREET ANNANDALE NSW 2038        | Commercial  |
| 10253  | 9A ALBION STREET ANNANDALE NSW 2038        | Commercial  |
| 10277  | 155 NELSON STREET ANNANDALE NSW 2038       | Commercial  |
| 10317  | 103 JOHNSTON STREET ANNANDALE NSW 2038     | Commercial  |
| 10333  | 99 JOHNSTON STREET ANNANDALE NSW 2038      | Commercial  |
| 10334  | 101 JOHNSTON STREET ANNANDALE NSW 2038     | Commercial  |
| 10351  | 75 JOHNSTON STREET ANNANDALE NSW 2038      | Commercial  |
| 10416  | 280 NORTON STREET LEICHHARDT NSW 2040      | Commercial  |
| 10432  | 1 ORANGE GROVE PLAZA LILYFIELD NSW 2040    | Commercial  |
| 10461  | 2 MARY STREET LILYFIELD NSW 2040           | Commercial  |
| 10518  | 1 NORTH STREET LEICHHARDT NSW 2040         | Commercial  |
| 10539  | 109 JOHNSTON STREET ANNANDALE NSW 2038     | Commercial  |
| 10540  | 109A JOHNSTON STREET ANNANDALE NSW 2038    | Commercial  |
| 10541  | 113 BOOTH STREET ANNANDALE NSW 2038        | Commercial  |
| 10585  | 7 BOOTH STREET ANNANDALE NSW 2038          | Commercial  |
| 10628  | 110 JOHNSTON STREET ANNANDALE NSW 2038     | Commercial  |
| 10629  | 114 JOHNSTON STREET ANNANDALE NSW 2038     | Commercial  |
| 10634  | 127 TRAFALGAR STREET ANNANDALE NSW 2038    | Commercial  |
| 10643  | 34 BOOTH STREET ANNANDALE NSW 2038         | Commercial  |
| 10671  | 120-122 JOHNSTON STREET ANNANDALE 2038     | Commercial  |
| 10687  | 33-53 NELSON STREET ANNANDALE NSW 2038     | Commercial  |
| 47     | 25-33 TERRY STREET ROZELLE 2039            | Educational |
| 48     | 25-33 TERRY STREET ROZELLE 2039            | Educational |
| 49     | 25-33 TERRY STREET ROZELLE 2039            | Educational |
| 492    | 40 VICTORIA ROAD ROZELLE 2039              | Educational |
| 2815   | 2-6 JUSTIN STREET LILYFIELD 2040           | Educational |
| 3043   | 2A-2B GORDON STREET ROZELLE 2039           | Educational |
| 3069   | 663 DARLING STREET ROZELLE 2039            | Educational |
| 3070   | 663 DARLING STREET ROZELLE 2039            | Educational |
| 3071   | 663 DARLING STREET ROZELLE 2039            | Educational |
| 3072   | 663 DARLING STREET ROZELLE 2039            | Educational |



| RTA_ID | ADDRESS                                    | LAND USE    |
|--------|--|-------------|
| 3073   | 663 DARLING STREET ROZELLE 2039            | Educational |
| 3074   | 663 DARLING STREET ROZELLE 2039            | Educational |
| 3076   | 663 DARLING STREET ROZELLE 2039            | Educational |
| 3103   | 57 NELSON STREET ROZELLE 2039              | Educational |
| 3226   | 279 JOHNSTON STREET ANNANDALE 2038         | Educational |
| 3228   | 279 JOHNSTON STREET ANNANDALE 2038         | Educational |
| 3229   | 279 JOHNSTON STREET ANNANDALE 2038         | Educational |
| 3440   | 44-46 SMITH STREET ROZELLE 2039            | Educational |
| 3454   | 4 AVENUE ROAD GLEBE 2037                   | Educational |
| 3457   | 4 AVENUE ROAD GLEBE 2037                   | Educational |
| 3459   | 4 AVENUE ROAD GLEBE 2037                   | Educational |
| 3461   | 4 AVENUE ROAD GLEBE 2037                   | Educational |
| 3620   | 4 AVENUE ROAD GLEBE 2037                   | Educational |
| 3626   | 4 AVENUE ROAD GLEBE 2037                   | Educational |
| 3627   | 4 AVENUE ROAD GLEBE 2037                   | Educational |
| 3629   | 44-46 SMITH STREET ROZELLE 2039            | Educational |
| 3632   | 4 AVENUE ROAD GLEBE 2037                   | Educational |
| 3684   | 44-46 SMITH STREET ROZELLE 2039            | Educational |
| 5283   | 114 VICTORIA ROAD ROZELLE 2039             | Educational |
| 5289   | 663 DARLING STREET ROZELLE 2039            | Educational |
| 5377   | 279 JOHNSTON STREET ANNANDALE 2038         | Educational |
| 5849   | Rozelle Child Care centre                  | Educational |
| 5850   | Rozelle Child Care centre                  | Educational |
| 5853   | Rozelle Child Care centre                  | Educational |
| 7161   | 160-180 BALMAIN ROAD LEICHHARDT 2040       | Educational |
| 7162   | 160-180 BALMAIN ROAD LEICHHARDT 2040       | Educational |
| 7163   | 160 - 180 BALMAIN ROAD LEICHHARDT NSW 2040 | Educational |
| 7337   | 160-180 BALMAIN ROAD LEICHHARDT 2040       | Educational |
| 7405   | CHURCH STREET LILYFIELD NSW 2040           | Educational |
| 7406   | CHURCH STREET LILYFIELD NSW 2040           | Educational |
| 7407   | CHURCH STREET LILYFIELD NSW 2040           | Educational |
| 7408   | CHURCH STREET LILYFIELD NSW 2040           | Educational |
| 7409   | CHURCH STREET LILYFIELD NSW 2040           | Educational |
| 7410   | CHURCH STREET LILYFIELD NSW 2040           | Educational |
| 7706   | 2-8 PERRY STREET LILYFIELD NSW 2040        | Educational |
| 7707   | 2-8 PERRY STREET LILYFIELD NSW 2040        | Educational |
| 7708   | 2-8 PERRY STREET LILYFIELD NSW 2040        | Educational |
| 7709   | 2-8 PERRY STREET LILYFIELD NSW 2040        | Educational |
| 7710   | 2-8 PERRY STREET LILYFIELD NSW 2040        | Educational |
| 7711   | 2-8 PERRY STREET LILYFIELD NSW 2040        | Educational |
| 8286   | 215 ELSWICK STREET LEICHHARDT NSW 2040     | Educational |
| 8287   | 215 ELSWICK STREET LEICHHARDT NSW 2040     | Educational |
| 8288   | 215 ELSWICK STREET LEICHHARDT NSW 2040     | Educational |
| 8569   | 215 ELSWICK STREET LEICHHARDT NSW 2040     | Educational |
| 8842   | 206 JOHNSTON STREET ANNANDALE NSW 2038     | Educational |



| RTA_ID | ADDRESS                                | LAND USE    |
|--------|--|-------------|
| 8843   | 206 JOHNSTON STREET ANNANDALE NSW 2038 | Educational |
| 8844   | 206 JOHNSTON STREET ANNANDALE NSW 2038 | Educational |
| 9889   | 26 BYRNES STREET ROZELLE NSW 2039      | Educational |
| 9891   | 465 BALMAIN ROAD LILYFIELD NSW 2040    | Educational |
| 9892   | 447 BALMAIN ROAD LILYFIELD NSW 2040    | Educational |
| 9893   | 423 BALMAIN ROAD LILYFIELD NSW 2040    | Educational |
| 9896   | 423 BALMAIN ROAD LILYFIELD NSW 2040    | Educational |
| 9897   | 26 BYRNES STREET ROZELLE NSW 2039      | Educational |
| 9898   | 26 BYRNES STREET ROZELLE NSW 2039      | Educational |
| 9899   | 467 BALMAIN ROAD LILYFIELD NSW 2040    | Educational |
| 9900   | 423 BALMAIN ROAD LILYFIELD NSW 2040    | Educational |
| 9901   | 467 BALMAIN ROAD LILYFIELD NSW 2040    | Educational |
| 9902   | 437 BALMAIN ROAD LILYFIELD NSW 2040    | Educational |
| 9903   | 423 BALMAIN ROAD LILYFIELD NSW 2040    | Educational |
| 9904   | 33 MANNING STREET ROZELLE NSW 2039     | Educational |
| 9905   | 435 BALMAIN ROAD LILYFIELD NSW 2040    | Educational |
| 9906   | 467 BALMAIN ROAD LILYFIELD NSW 2040    | Educational |
| 9907   | 423 BALMAIN ROAD LILYFIELD NSW 2040    | Educational |
| 9908   | 26 BYRNES STREET ROZELLE NSW 2039      | Educational |
| 9911   | 437 BALMAIN ROAD LILYFIELD NSW 2040    | Educational |
| 9912   | 465 BALMAIN ROAD LILYFIELD NSW 2040    | Educational |
| 9913   | 435 BALMAIN ROAD LILYFIELD NSW 2040    | Educational |
| 9916   | 33 MANNING STREET ROZELLE NSW 2039     | Educational |
| 9923   | 467 BALMAIN ROAD LILYFIELD NSW 2040    | Educational |
| 9926   | 423 BALMAIN ROAD LILYFIELD NSW 2040    | Educational |
| 9928   | 33 MANNING STREET ROZELLE NSW 2039     | Educational |
| 9929   | 423 BALMAIN ROAD LILYFIELD NSW 2040    | Educational |
| 9930   | 55 MOODIE STREET ROZELLE NSW 2039      | Educational |
| 9933   | 450 BALMAIN ROAD LILYFIELD NSW 2040    | Educational |
| 9934   | 33 MANNING STREET ROZELLE NSW 2039     | Educational |
| 9935   | 35 CLUBB STREET ROZELLE NSW 2039       | Educational |
| 9936   | 33 MANNING STREET ROZELLE NSW 2039     | Educational |
| 9937   | 459 BALMAIN ROAD LILYFIELD NSW 2040    | Educational |
| 9938   | 33 MANNING STREET ROZELLE NSW 2039     | Educational |
| 9939   | 465 BALMAIN ROAD LILYFIELD NSW 2040    | Educational |
| 9940   | 449 BALMAIN ROAD LILYFIELD NSW 2040    | Educational |
| 9941   | 447 BALMAIN ROAD LILYFIELD NSW 2040    | Educational |
| 9943   | 459 BALMAIN ROAD LILYFIELD NSW 2040    | Educational |
| 9950   | 467 BALMAIN ROAD LILYFIELD NSW 2040    | Educational |
| 9967   | 30 COLLINS STREET ANNANDALE NSW 2038   | Educational |
| 9968   | 30 COLLINS STREET ANNANDALE NSW 2038   | Educational |
| 9969   | 25 JOHNSTON STREET ANNANDALE NSW 2038  | Educational |
| 9970   | 25 JOHNSTON STREET ANNANDALE NSW 2038  | Educational |
| 9971   | 30 COLLINS STREET ANNANDALE NSW 2038   | Educational |
| 9972   | 25 JOHNSTON STREET ANNANDALE NSW 2038  | Educational |



| RTA_ID | ADDRESS                                     | LAND USE           |
|--------|---|--------------------|
| 9973   | 25 JOHNSTON STREET ANNANDALE NSW 2038       | Educational        |
| 9974   | 25 JOHNSTON STREET ANNANDALE NSW 2038       | Educational        |
| 10393  | 25 JOHNSTON STREET ANNANDALE NSW 2038       | Educational        |
| 10394  | 25 JOHNSTON STREET ANNANDALE NSW 2038       | Educational        |
| 10395  | 25 JOHNSTON STREET ANNANDALE NSW 2038       | Educational        |
| 10473  | CHURCH STREET LILYFIELD NSW 2040            | Educational        |
| 2025   | 68 VICTORIA ROAD ROZELLE 2039               | Hotel/Motel/Hostel |
| 2780   | 118 VICTORIA ROAD ROZELLE 2039              | Hotel/Motel/Hostel |
| 3625   | 262-264 GLEBE POINT ROAD GLEBE 2037         | Hotel/Motel/Hostel |
| 4815   | 757 DARLING STREET ROZELLE 2039             | Hotel/Motel/Hostel |
| 5729   | 38 VICTORIA ROAD ROZELLE 2039               | Hotel/Motel/Hostel |
| 6952   | 1 SHORT STREET LEICHHARDT 2040              | Hotel/Motel/Hostel |
| 7023   | 106-108 JOHNSTON STREET ANNANDALE 2038      | Hotel/Motel/Hostel |
| 7126   | 203 CATHERINE STREET LEICHHARDT 2040        | Hotel/Motel/Hostel |
| 7217   | 98 JOHNSTON STREET ANNANDALE 2038           | Hotel/Motel/Hostel |
| 7223   | 176A YOUNG STREET ANNANDALE 2038            | Hotel/Motel/Hostel |
| 10337  | 105 JOHNSTON STREET ANNANDALE NSW 2038      | Hotel/Motel/Hostel |
| 876    | 131 VICTORIA ROAD ROZELLE 2039              | Industrial         |
| 2480   | 26 PERCIVAL STREET LILYFIELD 2040           | Industrial         |
| 4510   | 7 MOORE LANE ROZELLE 2039                   | Industrial         |
| 1179   | 579 DARLING STREET ROZELLE 2039             | Medical            |
| 1738   | 540 DARLING STREET ROZELLE 2039             | Medical            |
| 1767   | 104-108 VICTORIA ROAD ROZELLE 2039          | Medical            |
| 1905   | 667 DARLING STREET ROZELLE 2039             | Medical            |
| 2749   | 1 HORNSEY STREET ROZELLE 2039               | Medical            |
| 2831   | 77 VICTORIA ROAD ROZELLE 2039               | Medical            |
| 3353   | 248 GLEBE POINT ROAD GLEBE 2037             | Medical            |
| 3369   | 431 GLEBE POINT ROAD GLEBE 2037             | Medical            |
| 3767   | 670 DARLING STREET ROZELLE 2039             | Medical            |
| 4688   | 132 VICTORIA ROAD ROZELLE 2039              | Medical            |
| 5072   | 33 EWELL STREET BALMAIN 2041                | Medical            |
| 7274   | 62 MOORE STREET LEICHHARDT 2040             | Medical            |
| 8289   | 212 NORTON STREET LEICHHARDT NSW 2040       | Medical            |
| 8412   | 256 - 258 NORTON STREET LEICHHARDT NSW 2040 | Medical            |
| 9049   | 185 JOHNSTON STREET ANNANDALE NSW 2038      | Medical            |
| 9055   | 187 JOHNSTON STREET ANNANDALE NSW 2038      | Medical            |
| 9080   | 133 JOHNSTON STREET ANNANDALE NSW 2038      | Medical            |
| 9225   | 152 JOHNSTON STREET ANNANDALE NSW 2038      | Medical            |
| 9296   | 154 JOHNSTON STREET ANNANDALE NSW 2038      | Medical            |
| 9763   | 199 JOHNSTON STREET ANNANDALE NSW 2038      | Medical            |
| 9976   | 37 NELSON STREET ANNANDALE NSW 2038         | Medical            |
| 9977   | 79 NELSON STREET ANNANDALE NSW 2038         | Medical            |
| 10538  | 4 VIEW STREET ANNANDALE NSW 2038            | Medical            |
| 1      | 72 TERRY STREET ROZELLE 2039                | Mixed-use          |
| 883    | 658 DARLING STREET ROZELLE 2039             | Mixed-use          |



| RTA_ID | ADDRESS                                     | LAND USE  |
|--------|---|-----------|
| 925    | 617 DARLING STREET ROZELLE 2039             | Mixed-use |
| 1162   | 660 DARLING STREET ROZELLE 2039             | Mixed-use |
| 1219   | 627-629 DARLING STREET ROZELLE 2039         | Mixed-use |
| 2288   | 77-79 LILYFIELD ROAD LILYFIELD 2040         | Mixed-use |
| 2329   | 77-79 LILYFIELD ROAD LILYFIELD 2040         | Mixed-use |
| 2332   | 77-79 LILYFIELD ROAD LILYFIELD 2040         | Mixed-use |
| 2338   | 639 DARLING STREET ROZELLE 2039             | Mixed-use |
| 2419   | 728 DARLING STREET ROZELLE 2039             | Mixed-use |
| 2458   | 602-604 DARLING STREET ROZELLE 2039         | Mixed-use |
| 2641   | 736 DARLING STREET ROZELLE 2039             | Mixed-use |
| 2666   | 599 DARLING STREET ROZELLE 2039             | Mixed-use |
| 2675   | 613-615 DARLING STREET ROZELLE 2039         | Mixed-use |
| 2708   | 135 MULLENS STREET ROZELLE 2039             | Mixed-use |
| 2748   | 43A CRESCENT STREET ROZELLE 2039            | Mixed-use |
| 2806   | 35 TERRY STREET ROZELLE 2039                | Mixed-use |
| 2814   | 402 CATHERINE STREET LILYFIELD 2040         | Mixed-use |
| 2817   | 402 CATHERINE STREET LILYFIELD 2040         | Mixed-use |
| 2960   | 678 DARLING STREET ROZELLE 2039             | Mixed-use |
| 2975   | 122 TERRY STREET ROZELLE 2039               | Mixed-use |
| 3212   | 118-124 TERRY STREET ROZELLE 2039           | Mixed-use |
| 3213   | 118-124 TERRY STREET ROZELLE 2039           | Mixed-use |
| 3376   | 4-26 MANSFIELD STREET ROZELLE 2039          | Mixed-use |
| 3617   | 4 AVENUE ROAD GLEBE 2037                    | Mixed-use |
| 3768   | 619 DARLING STREET ROZELLE 2039             | Mixed-use |
| 3809   | 666 DARLING STREET ROZELLE 2039             | Mixed-use |
| 3936   | 635 DARLING STREET ROZELLE 2039             | Mixed-use |
| 4393   | 656A DARLING STREET ROZELLE 2039            | Mixed-use |
| 5087   | 625 DARLING STREET ROZELLE 2039             | Mixed-use |
| 5183   | 133 MULLENS STREET ROZELLE 2039             | Mixed-use |
| 5215   | 621 DARLING STREET ROZELLE 2039             | Mixed-use |
| 5421   | 664 DARLING STREET ROZELLE 2039             | Mixed-use |
| 5532   | 662 DARLING STREET ROZELLE 2039             | Mixed-use |
| 5534   | 623 DARLING STREET ROZELLE 2039             | Mixed-use |
| 5651   | 626 DARLING STREET ROZELLE 2039             | Mixed-use |
| 6159   | 78 BOOTH STREET ANNANDALE 2038              | Mixed-use |
| 7842   | 5 MARY STREET LILYFIELD NSW 2040            | Mixed-use |
| 7906   | 151 - 153 LILYFIELD ROAD LILYFIELD NSW 2040 | Mixed-use |
| 7948   | 314 - 316 NORTON STREET LEICHHARDT NSW 2040 | Mixed-use |
| 8285   | 215 ELSWICK STREET LEICHHARDT NSW 2040      | Mixed-use |
| 8411   | 25 ALLEN STREET LEICHHARDT NSW 2040         | Mixed-use |
| 9890   | 3 WHARF ROAD LILYFIELD NSW 2040             | Mixed-use |
| 9922   | 26 BYRNES STREET ROZELLE NSW 2039           | Mixed-use |
| 9924   | 461 BALMAIN ROAD LILYFIELD NSW 2040         | Mixed-use |
| 9927   | 3 WHARF ROAD LILYFIELD NSW 2040             | Mixed-use |
| 9931   | 26 BYRNES STREET ROZELLE NSW 2039           | Mixed-use |



| RTA_ID | ADDRESS   | LAND USE               |
|--------|---|------------------------|
| 9932   | 35 CLUBB STREET ROZELLE NSW 2039                  | Mixed-use              |
| 9978   | 36-50 TAYLOR STREET ANNANDALE NSW 2038            | Mixed-use              |
| 10359  | 34 TAYLOR STREET ANNANDALE NSW 2038               | Mixed-use              |
| 10370  | 36-50 TAYLOR STREET ANNANDALE NSW 2038            | Mixed-use              |
| 10383  | 62 BOOTH STREET ANNANDALE NSW 2038                | Mixed-use              |
| 10384  | 62 BOOTH STREET ANNANDALE NSW 2038                | Mixed-use              |
| 1787   | 2A-2B GORDON STREET ROZELLE 2039                  | Place of Worship       |
| 2585   | 87A MULLENS STREET BALMAIN 2041                   | Place of Worship       |
| 2987   | 15 QUIRK STREET ROZELLE 2039                      | Place of Worship       |
| 3068   | 668 DARLING STREET ROZELLE 2039                   | Place of Worship       |
| 3408   | 2 EDWARD STREET GLEBE 2037                        | Place of Worship       |
| 4738   | 665A DARLING STREET ROZELLE 2039                  | Place of Worship       |
| 5360   | 21 HENRY STREET LEICHHARDT 2040                   | Place of Worship       |
| 7105   | Johnston St & Collins St, Annandale NSW 2038      | Place of Worship       |
| 7226   | 120-122 JOHNSTON STREET ANNANDALE 2038            | Place of Worship       |
| 9982   | 34 COLLINS STREET ANNANDALE NSW 2038              | Place of Worship       |
| 9983   | 34 COLLINS STREET ANNANDALE NSW 2038              | Place of Worship       |
| 10017  | 49 TRAFALGAR STREET ANNANDALE NSW 2038            | Place of Worship       |
| 10332  | 49 TRAFALGAR STREET ANNANDALE NSW 2038            | Place of Worship       |
| 10354  | 49 TRAFALGAR STREET ANNANDALE NSW 2038            | Place of Worship       |
| 2251   | 99 MOORE STREET LEICHHARDT 2040                   | Recording Studio       |
| 2702   | 64-66 VICTORIA ROAD ROZELLE 2039                  | Recording Studio       |
| 2799   | 111 MOORE STREET LEICHHARDT 2040                  | Recording Studio       |
| 3367   | 4-26 MANSFIELD STREET ROZELLE 2039                | Recording Studio       |
| 3368   | 4-26 MANSFIELD STREET ROZELLE 2039                | Recording Studio       |
| 7232   | 67 JOHN STREET LEICHHARDT 2040                    | Recording Studio       |
| 8839   | 85 ROSE STREET ANNANDALE NSW 2038                 | Recording Studio       |
| 50     | Balmain secondary college park                    | Recreational - Active  |
| 76     | Costellation Playground                           | Recreational - Active  |
| 225    | HENLEY MARINE DRIVE DRUMMOYNE 2047                | Recreational - Active  |
| 2290   | 20 WELLINGTON STREET ROZELLE 2039                 | Recreational - Active  |
| 3456   | 55 LEICHHARDT STREET GLEBE 2037                   | Recreational - Active  |
| 3458   | Jubilee Oval - Jubilee park                       | Recreational - Active  |
| 3462   | Jubilee Park playground                           | Recreational - Active  |
| 7137   | Evan Jones playground                             | Recreational - Active  |
| 7278   | MOORE STREET-WEST LEICHHARDT 2040                 | Recreational - Active  |
| 7411   | LEICHHARDT PARK GLOVER STREET LEICHHARDT NSW 2040 | Recreational - Active  |
| 7412   | LEICHHARDT PARK GLOVER STREET LEICHHARDT NSW 2040 | Recreational - Active  |
| 7413   | LEICHHARDT PARK GLOVER STREET LEICHHARDT NSW 2040 | Recreational - Active  |
| 9831   | EASTON PARK ROZELLE NSW 2039                      | Recreational - Active  |
| 9886   | BRIDGEWATER PARK MARGARET STREET ROZELLE NSW 2039 | Recreational - Active  |
| 9887   | KING GEORGE PARK MANNING STREET ROZELLE NSW 2039  | Recreational - Active  |
| 9945   | CALLAN PARK WATERFRONT DRIVE LILYFIELD NSW 2040   | Recreational - Active  |
| 55     | 1A WULUMAY CLOSE ROZELLE 2039                     | Recreational - Passive |
| 147    | DAY STREET DRUMMOYNE 2047                         | Recreational - Passive |



| RTA_ID | ADDRESS  | LAND USE               |
|--------|--|------------------------|
| 693    | 22 PRINCE STREET ROZELLE 2039  | Recreational - Passive |
| 1446   | 7 THE CRESCENT ANNANDALE 2038  | Recreational - Passive |
| 2414   | 23-29 MACKENZIE STREET ROZELLE 2039                                  | Recreational - Passive |
| 2426   | 17 WHITE STREET LILYFIELD 2040                                       | Recreational - Passive |
| 2902   | 5 TREVOR STREET LILYFIELD 2040                                       | Recreational - Passive |
| 3463   | CHAPMAN ROAD GLEBE 2037  | Recreational - Passive |
| 3924   | 39-73 MOORE STREET LEICHHARDT 2040                                   | Recreational - Passive |
| 5271   | 17-29 COOK STREET ROZELLE 2039                                       | Recreational - Passive |
| 6993   | 152 BALMAIN ROAD LEICHHARDT 2040                                     | Recreational - Passive |
| 7134   | MACKENZIE STREET LEICHHARDT 2040                                     | Recreational - Passive |
| 7268   | 217-219 NORTON STREET LEICHHARDT 2040                                | Recreational - Passive |
| 7313   | 1A STYLES STREET LEICHHARDT 2040                                     | Recreational - Passive |
| 7414   | Leichhardt Park Glover St, Sydney NSW 2040                           | Recreational - Passive |
| 8836   | Whites Creek Valley Park White St & Piper Street, Annandale NSW 2038 | Recreational - Passive |
| 9467   | JOHNSTON CREEK PARK NELSON STREET ANNANDALE NSW 2038                 | Recreational - Passive |
| 9834   | BICENTENNIAL PARK CHAPMAN ROAD GLEBE NSW 2037                        | Recreational - Passive |
| 9835   | FEDERAL PARK ANNANDALE NSW 2038                                      | Recreational - Passive |
| 9946   | CALLAN PARK WATERFRONT DRIVE LILYFIELD NSW 2040                      | Recreational - Passive |
| 9947   | CALLAN PARK WATERFRONT DRIVE LILYFIELD NSW 2040                      | Recreational - Passive |
| 9948   | CALLAN PARK WATERFRONT DRIVE LILYFIELD NSW 2040                      | Recreational - Passive |
| 9949   | CALLAN PARK WATERFRONT DRIVE LILYFIELD NSW 2040                      | Recreational - Passive |
| 10428  | Hinsby Park  | Recreational - Passive |
| 10431  | HUTCHINSON STREET ANNANDALE NSW 2038                                 | Recreational - Passive |



## **Annexure G** RBL and NML data by Noise Catchment Area

Table 24: RBL data by Noise Catchment Area

| NCA   | EIS Reference  | Rating Background Level (RBL) dB(A) |         |       |  |  |  |  |  |
|-------|--|-------------------------------------|---------|-------|--|--|--|--|--|
|       | Monitoring<br>location ID  | Day                                 | Evening | Night | Morning<br>shoulder<br>(5 am to 7 am) <sup>3</sup> | Evening<br>shoulder (10pm<br>to 12am) <sup>3</sup> |  |  |  |
| NCA10 | L.02   | 51                                  | 49      | 42    | 47   | 46   |  |  |  |
| NCA11 | L.02   | 51                                  | 49      | 42    | 47   | 46   |  |  |  |
| NCA12 | L.01   | 51                                  | 47      | 40    | 46   | 44   |  |  |  |
| NCA13 | L.01   | 51                                  | 47      | 40    | 46   | 44   |  |  |  |
| NCA14 | L.01   | 51                                  | 47      | 40    | 46   | 44   |  |  |  |
| NCA15 | RTA TJ914-03<br>L03 <sup>1</sup>                                       | 51                                  | 52      | 42    | 47   | 47   |  |  |  |
| NCA16 | R.01   | 54                                  | 52      | 44    | 49   | 48   |  |  |  |
| NCA17 | R.06   | 57                                  | 55      | 47    | 52   | 51   |  |  |  |
| NCA18 | R.06   | 57                                  | 55      | 47    | 52   | 51   |  |  |  |
| NCA19 | R.01   | 54                                  | 52      | 44    | 49   | 48   |  |  |  |
| NCA20 | RTA TJ914-03<br>L03 <sup>1</sup>                                       | 51                                  | 52      | 42    | 47   | 47   |  |  |  |
| NCA21 | R.15   | 48                                  | 48      | 42    | 45   | 45   |  |  |  |
| NCA22 | R.10   | 54                                  | 45      | 39    | 47   | 42   |  |  |  |
| NCA23 | R.08   | 49                                  | 46      | 38    | 44   | 42   |  |  |  |
| NCA24 | R.01   | 54                                  | 52      | 44    | 49   | 48   |  |  |  |
| NCA25 | R.02   | 51                                  | 51      | 45    | 48   | 48   |  |  |  |
| NCA26 | R.04   | 65                                  | 63      | 51    | 58   | 57   |  |  |  |
| NCA27 | R.16   | 49                                  | 49      | 42    | 46   | 46   |  |  |  |
| NCA28 | AECOM REF<br>Glebe Island<br>Multi-user<br>facility, 2018 <sup>2</sup> | 50                                  | 51      | 47    | 49   | 49   |  |  |  |
| NCA29 | R.03   | 61                                  | 60      | 44    | 53   | 52   |  |  |  |
| NCA30 | R.03   | 61                                  | 60      | 44    | 53   | 52   |  |  |  |
| NCA31 | 1.02   | 63                                  | 58      | 43    | 53   | 51   |  |  |  |
| NCA32 | 1.02   | 63                                  | 58      | 43    | 53   | 51   |  |  |  |



| NCA                | EIS Reference Rating Background Level (RBL) dB(A) |     |         |       |  |  |  |  |  |
|--------------------|---|-----|---------|-------|--|--|--|--|--|
|                    | Monitoring location ID                            | Day | Evening | Night | Morning<br>shoulder<br>(5 am to 7 am) <sup>3</sup> | Evening<br>shoulder (10pm<br>to 12am) <sup>3</sup> |  |  |  |
| NCA33              | 1.02  | 63  | 58      | 43    | 53   | 51   |  |  |  |
| NCA34              | 1.01  | 65  | 60      | 46    | 56   | 53   |  |  |  |
| NCA35              | 1.01  | 65  | 60      | 46    | 56   | 53   |  |  |  |
| NCA36              | RTA TJ914-03<br>L01 <sup>1</sup>                  | 58  | 57      | 43    | 50   | 50   |  |  |  |
| NCA37 <sup>4</sup> | -   | -   | -       | -     | -  | -  |  |  |  |
| NCA38              | RTA TJ914-03<br>L02 <sup>1</sup>                  | 60  | 56      | 43    | 52   | 50   |  |  |  |
| NCA39              | L.01  | 51  | 47      | 40    | 46   | 44   |  |  |  |
| NCA40              | P.01  | 51  | 49      | 41    | 46   | 45   |  |  |  |

#### Notes:

- 1. Noise monitoring data for these locations are taken from additional noise monitoring carried out by Renzo Tonin & Associates on February/March 2019 (M4-M5 LINK ROZELLE INTERCHANGE - Additional Noise Monitoring Report dated 11 April 2019 ref: TJ914-03 01.03 F01 WCX3B Additional Monitoring (r0))
- 2. Noise monitoring data for these locations are taken from the Review of Environmental Factors Glebe Island Multi-User facility, available on (last checked 19/03/2019): https://www.portauthoritynsw.com.au/media/2880/180124-reffinal\_full\_report.pdf
  3. Applies Monday to Saturday
- 4. No residential properties in this NCA.



Table 25: NML by Noise Catchment Area

| NCA   | EIS Monitoring<br>Location       |                                       |     |         |       |                                 |                                 |           | Sleep disturbance NML<br>L <sub>A1(1min)</sub> , dB(A) |  |
|-------|----------------------------------|---------------------------------------|-----|---------|-------|---------------------------------|---------------------------------|-----------|--|--|
|       |                                  | Standard Hours Outside Standard Hours |     |         |       |                                 |                                 |           |  |  |
|       |                                  | Day                                   | Day | Evening | Night | Morning shoulder (5 am to 7 am) | Evening shoulder (10pm to 12am) | Screening | Maximum  |  |
| NCA10 | L.02                             | 61                                    | 56  | 54      | 47    | 52                              | 51                              | 57        | 65   |  |
| NCA11 | L.02                             | 61                                    | 56  | 54      | 47    | 52                              | 51                              | 57        | 65   |  |
| NCA12 | L.01                             | 61                                    | 56  | 52      | 45    | 51                              | 49                              | 55        | 65   |  |
| NCA13 | L.01                             | 61                                    | 56  | 52      | 45    | 51                              | 49                              | 55        | 65   |  |
| NCA14 | L.01                             | 61                                    | 56  | 52      | 45    | 51                              | 49                              | 55        | 65   |  |
| NCA15 | RTA TJ914-03<br>L03 <sup>1</sup> | 61                                    | 56  | 56      | 47    | 52                              | 52                              | 57        | 65   |  |
| NCA16 | R.01                             | 64                                    | 59  | 57      | 49    | 54                              | 53                              | 59        | 65   |  |
| NCA17 | R.06                             | 67                                    | 62  | 60      | 52    | 57                              | 56                              | 62        | 65   |  |
| NCA18 | R.06                             | 67                                    | 62  | 60      | 52    | 57                              | 56                              | 62        | 65   |  |
| NCA19 | R.01                             | 64                                    | 59  | 57      | 49    | 54                              | 53                              | 59        | 65   |  |
| NCA20 | RTA TJ914-03<br>L03 <sup>1</sup> | 61                                    | 56  | 56      | 47    | 52                              | 52                              | 57        | 65   |  |
| NCA21 | R.15                             | 58                                    | 53  | 53      | 47    | 50                              | 50                              | 57        | 65   |  |
| NCA22 | R.10                             | 64                                    | 59  | 50      | 44    | 52                              | 47                              | 54        | 65   |  |
| NCA23 | R.08                             | 59                                    | 54  | 51      | 43    | 49                              | 47                              | 53        | 65   |  |

Noise and Vibration Management Plan

PAGE 107



| NCA   | EIS Monitoring Construction Noise Management Level L <sub>Aeq(15min),</sub> dB(A) |                                       |     |         |       |                                 |                                 | Sleep disturbance NML<br>L <sub>A1(1min)</sub> , dB(A) |         |
|-------|---|---------------------------------------|-----|---------|-------|---------------------------------|---------------------------------|--|---------|
|       | Location  | Standard Hours Outside Standard Hours |     |         |       |                                 |                                 |  |         |
|       |   | Day                                   | Day | Evening | Night | Morning shoulder (5 am to 7 am) | Evening shoulder (10pm to 12am) | Screening  | Maximum |
| NCA24 | R.01  | 64                                    | 59  | 57      | 49    | 54                              | 53                              | 59   | 65      |
| NCA25 | R.02  | 61                                    | 56  | 56      | 50    | 53                              | 53                              | 60   | 65      |
| NCA26 | R.04  | 75                                    | 70  | 68      | 56    | 63                              | 62                              | 66   | 65      |
| NCA27 | R.16  | 59                                    | 54  | 54      | 47    | 51                              | 51                              | 57   | 65      |
| NCA28 | AECOM REF<br>Glebe Island<br>Multi-user<br>facility, 2018 <sup>2</sup>            | 60                                    | 55  | 54      | 52    | 54                              | 54                              | 62   | 65      |
| NCA29 | R.03  | 71                                    | 66  | 65      | 49    | 58                              | 57                              | 59   | 65      |
| NCA30 | R.03  | 71                                    | 66  | 65      | 49    | 58                              | 57                              | 59   | 65      |
| NCA31 | 1.02  | 73                                    | 68  | 63      | 48    | 58                              | 56                              | 58   | 65      |
| NCA32 | 1.02  | 73                                    | 68  | 63      | 48    | 58                              | 56                              | 58   | 65      |
| NCA33 | 1.02  | 73                                    | 68  | 63      | 48    | 58                              | 56                              | 58   | 65      |
| NCA34 | 1.01  | 75                                    | 70  | 65      | 51    | 61                              | 58                              | 61   | 65      |
| NCA35 | 1.01  | 75                                    | 70  | 65      | 51    | 61                              | 58                              | 61   | 65      |
| NCA36 | RTA TJ914-03<br>L01 <sup>1</sup>  | 68                                    | 63  | 62      | 48    | 55                              | 55                              | 58   | 65      |
| NCA37 | -   | -                                     | -   | -       | -     | -                               | -                               | -  | 65      |

Noise and Vibration Management Plan

PAGE 108



| NCA   | EIS Monitoring<br>Location       | Construction Noise Management Level L <sub>Aeq(15min)</sub> , dB(A) |     |         |       |                                 |                                 |                                 | Sleep disturbance NML |  |
|-------|----------------------------------|---|-----|---------|-------|---------------------------------|---------------------------------|---------------------------------|-----------------------|--|
|       |                                  | Standard Hours Outside Standard Hours                               |     |         |       |                                 |                                 | - L <sub>A1(1min)</sub> , dB(A) |                       |  |
|       |                                  | Day   | Day | Evening | Night | Morning shoulder (5 am to 7 am) | Evening shoulder (10pm to 12am) | Screening                       | Maximum               |  |
| NCA38 | RTA TJ914-03<br>L02 <sup>1</sup> | 70  | 65  | 61      | 48    | 57                              | 55                              | 58                              | 65                    |  |
| NCA39 | L.01                             | 61  | 56  | 52      | 45    | 51                              | 49                              | 59                              | 65                    |  |
| NCA40 | P.01                             | 61  | 56  | 54      | 46    | 51                              | 50                              | 60                              | 65                    |  |

Noise and Vibration Management Plan